TENTATIVE AGENDA & MEETING NOTICE BOARD OF COUNTY COMMISSIONERS

TUESDAY, AUGUST 15, 2017 5:30 P.M.

WATAUGA COUNTY ADMINISTRATION BUILDING COMMISSIONERS' BOARD ROOM

TIME	#	TOPIC	PRESENTER	PAGE
5:30	1	CALL REGULAR MEETING TO ORDER		
	2	APPROVAL OF MINUTES: August 1, 2017, Regular Meeting August 1, 2017, Closed Session		1
	3	APPROVAL OF THE AUGUST 15, 2017 AGENDA		9
5:35	4	PROPOSED "ROUND UP FOR THE GREENWAY" PROCLAMATION	Ms. Wendy Patoprsty	11
5:40	5	NAACP PRESENTATION	Ms. Ingrid Kraus Mr. Jeff Voyer Mr. Rene Ochua	13
5:55	6	PROPOSED AMENDMENTS TO THE ORDINANCE TO GOVERN SUBDIVISIONS AND MULTI-UNIT STRUCTURES	MR. RIC MATTAR MR. JOE FURMAN	15
6:00	7	SANITATION MATTERS A. Bid Award Request for Recycling Roll Off Truck B. Bid Award Request for Tilt Trailer	Mr. J. V. Potter	89 91
6:05	8	PROPOSED ADDITIONAL APPROPRIATION OF STATE FUNDS FOR SENIOR CENTERS	Ms. Angie Boitnotte	93
6:10	9	TAX MATTERS A. Monthly Collections Report B. Refunds & Releases	Mr. Larry Warren	95 97
6:15	10	VAYA HEALTH QUARTERLY REPORT	Ms. Margaret Pierce	111
6:20	11	MISCELLANEOUS ADMINISTRATIVE MATTERS A. Boards and Commissions B. Announcements	Mr. Deron Geouque	115 119
6:25	12	PUBLIC COMMENT		122
7:25	13	Break		122
7:30	14	CLOSED SESSION Attorney/Client Matters – G. S. 143-318.11(a)(3)		122
7:45	15	ADJOURN		

AGENDA ITEM 2:

APPROVAL OF MINUTES:

August 1, 2017, Regular Meeting August 1, 2017, Closed Session



MINUTES

WATAUGA COUNTY BOARD OF COMMISSIONERS TUESDAY, AUGUST 1, 2017

The Watauga County Board of Commissioners held a regular meeting, as scheduled, on Tuesday, August 1, 2017, at 8:30 A.M. in the Commissioners' Board Room of the Watauga County Administration Building, Boone, North Carolina.

PRESENT: John Welch, Chairman

Billy Kennedy, Vice-Chairman Jimmy Hodges, Commissioner Larry Turnbow, Commissioner Perry Yates, Commissioner Andrea Capua, County Attorney Deron Geouque, County Manager Anita J. Fogle, Clerk to the Board

Chairman Welch called the meeting to order at 8:31 A.M.

Commissioner Hodges opened with prayer and Commissioner Turnbow led the Pledge of Allegiance.

APPROVAL OF MINUTES

Chairman Welch called for consideration of amendments to the July 18, 2017, regular and closed session minutes.

Vice-Chairman Kennedy, seconded by Commissioner Hodges, moved to approve the July 18, 2017, regular meeting minutes as presented.

VOTE: Aye-5 Nay-0

Vice-Chairman Kennedy, seconded by Commissioner Hodges, moved to approve the July 18, 2017, closed session minutes as presented.

VOTE: Aye-5 Nay-0

APPROVAL OF AGENDA

Chairman Welch called for additions and/or corrections to the August 1, 2017, agenda.

County Manager Geouque requested to add the following to the agenda: a vehicle purchase request from the Sheriff's Office and a request from Ms. Brittany Tensi to locate a "Little Free Pantry" on County property.

Vice-Chairman Kennedy, seconded by Commissioner Yates, moved to approve the August 1, 2017, agenda as amended.

VOTE: Aye-5 Nay-0

"LITTLE FREE PANTRY OF BOONE" REQUEST

Ms. Brittany Tensi requested to place a "Little Free Pantry" on County property at the Human Services Building. The pantry would house donated non-perishable food items that would be available for discreet use for those in need. Mr. Tom Hughes, Director of Social Services, suggested replacing the ashtray trash can at the entrance of the building with the pantry.

After lengthy discussion, Commissioner Yates, seconded by Commissioner Turnbow, moved to approve having a "Little Free Pantry" placed on County property at the Human Services Complex for a one year trial (with an evaluation at the end of that year) contingent upon meeting Town of Boone regulations and the County Manager and Social Services Director working out the logistics.

VOTE: Aye-5 Nay-0

TOURISM DEVELOPMENT AUTHORITY REPORT

Mr. Wright Tilley, Watauga County TDA Director, updated the Board on Tourism Development Authority matters and discussed future tourism infrastructure considerations. The report was for information only and, therefore, no action was taken.

BOARD OF ELECTIONS PROPOSED CONTRACT

Mr. Matt Snyder, Board of Elections Director, requested the Board approve a five (5) year contract with Election Systems & Software, LLC ("ES&S")/Printelect for voting machines and software contingent upon 1) County Attorney review, 2) the contract would still be valid if new equipment was purchased from ES&S/Printelect, and 3) if new equipment was purchased from a different vendor that the contract would end with no penalty or obligation. Mr. Snyder stated that the local Board of Elections voted unanimously to approve the contract with ES&S/Printelect in the amount of \$28,114.76 annually. Adequate funds have been budgeted to cover this expense.

Commissioner Yates, seconded by Commissioner Turnbow, moved to approve the five (5) year contract with Election Systems & Software, LLC ("ES&S")/Printelect in the amount of \$28,114.76 annually and contingent upon 1) the County Attorney's review, 2) the contract would still be valid if new equipment was purchased from ES&S/Printelect, and 3) if new equipment was purchased from a different vendor that the contract would end with no penalty or obligation.

VOTE: Aye-5 Nay-0

PROPOSED RESOLUTION SCHEDULING THE OCTENNIAL REAPPRAISAL

Tax Administrator Larry Warren presented a proposed resolution establishing the reappraisal schedule to be effective January 1, 2022.

Vice-Chairman Kennedy, seconded by Commissioner Yates, moved to adopt the Resolution Scheduling the Octennial Reappraisal as presented.

VOTE: Aye-5 Nay-0

BUDGET AMENDMENTS

County Manager Geouque reviewed the following budget amendments:

Account #	Description	Debit	Credit
103991-399100	Fund Balance		\$214,205
109800-498021	Transfer to Capital Projects Fund	\$214,205	
213980-398100	Transfer from General Fund		\$214,205
219930-459122	WCS CIP – Projectors	\$75,060	
219930-459122	WCS CIP – Computers	\$30,850	
219930-459122	WCS CIP – Vehicles	\$2,911	
219930-459122	WCS CIP – Batting Facility	\$1,8 69 70	
219930-459122	WCS CIP – Mabel Fuel Tank Removal	\$103,514	

The amendment returned unused CIP funds from the completed projects listed above to set aside capital project funds for the schools.

Commissioner Yates, seconded by Vice-Chairman Kennedy, moved to approve the budget amendments as presented by the County Manager.

VOTE: Aye-5 Nay-0

MISCELLANEOUS ADMINISTRATIVE MATTERS

A. Sheriff's Office Vehicle Purchase Request

County Manager Geouque stated that the Sheriff's Office requested to purchase six Ford Utility Interceptor AWDs as approved in the FY 2018 budget. The North Carolina Sheriff's Association has a vehicle procurement program in which all franchise dealers throughout North Carolina are invited to submit bids in the same way that State contract bids are received. Asheville Ford provided the low bid for the requested vehicles at \$27,345.28 each. A quote was also requested from Modern Ford which was \$1,260.72 per unit higher than Asheville Ford. Up-fitting for the vehicles from DANA Safety Supply, Inc., was also requested at a cost of \$5,680.12 per vehicle. The amount for the six vehicles, including the up-fitting, tags and taxes, came to a total of \$203,110.56.

The Sheriff's Office also requested the updating of communications equipment which was approved in the FY 2018 budget. The following were requested for purchase from Wireless Communications via N.C. State contract pricing: six Motorola APX6500 Single band radios (for vehicles) at a costs of \$3,901.88 each and seven Motorola APX800 Dual band radios (hand held) at a costs of \$6,560.50 each which is a discount of \$600 per unit.

Vice-Chairman Kennedy, seconded by Commissioner Turnbow, moved to approve the purchase of six Ford Utility Interceptor AWDs from Asheville Ford and up-fitting for the vehicles from DANA Safety Supply, Inc., with the amount for the six vehicles, including the up-fitting, tags and taxes, totaling \$203,110.56 and to approve the purchase from Wireless Communications via N.C. State contract pricing: six Motorola APX6500 Single band radios (for vehicles) at a cost of \$3,901.88 each and seven Motorola APX800 Dual band radios (hand held) at a cost of \$6,560.50.

VOTE: Aye-5 Nay-0

B. Watauga Humane Society Paving Request

County Manager Geouque stated that at a previous Board meeting, the Watauga Humane Society requested assistance in paying for the paving of their driveway and parking lot. The following four bids were received for a four inch paved surface:

Bidder	Amount
Boone Paving & Asphalt, Inc.	\$72,480
Shatley Construction/Paving Co., Inc.	\$67,572
Tri-County Paving, Inc.	\$66,901
Moretz Paving, Inc.	\$63,068

Moretz Paving was the lowest responsible bidder. The request is for the County to pay for the paving with the understanding that the Humane Society will pay the amount back over several years via a reduction from their annual County allocation.

The necessary documents, as drawn by the County Attorney, regarding the repayment of funds for the paving were presented. The Humane Society would make fifteen (15) annual payments in the amount of \$4,204.54 each to repay the County a total of \$63,068 for paving the road and parking lot at the facility.

Commissioner Turnbow, seconded by Commissioner Yates, moved to award the bid to Moretz Paving, Inc. in the amount of \$63,068; accept the amendments to the modification agreement and promissory note; and approve fifteen (15) annual payments from the Humane Society in the amount of \$4,204.54 each year to be deducted from the County's annual allocation of funds to the Humane Society.

VOTE: Aye-5 Nay-0

C. Boards and Commissions

County Manager Geouque presented the following for consideration:

Economic Development Commission

The terms of two members of the Economic Development Commission expired in June. Mr. Ed Evans and Mr. Tommy Sofield have served two consecutive terms and are, therefore, not eligible for reappointment. Each term is for three years. No action was taken.

Appalachian Regional Library Board

The Watauga County Library Board recommends that Ms. Kathy Idol be appointed to the Appalachian Regional Library Board to begin a new term replacing Audrey Hartley, whose regional and local term expires in August.

Vice-Chairman Kennedy, seconded by Commissioner Turnbow, moved to waive the second reading and appoint Ms. Kathy Idol to the Appalachian Regional Library Board beginning in August 2017.

VOTE: Aye-5 Nay-0

Watauga County Library Board

The Watauga County Library Board recommends that Ms. Ala Sue Moretz be reappointed to the Watauga County Library Board to begin a second term that would end August 2021.

Vice-Chairman Kennedy, seconded by Commissioner Turnbow, moved to waive the second reading and reappoint Ms. Ala Sue Moretz to the Watauga County Library Board with her term to end in August 2021.

VOTE: Aye-5 Nay-0

D. Announcements

County Manager Geouque announced that the North Carolina Association of County Commissioners' (NCACC) Annual Conference is scheduled for August 10-13, 2017, in Forsyth County.

PUBLIC COMMENT

Ms. Alice Roess signed-up to speak during public comment but had left the meeting prior to the public comment period.

Commissioner Yates commended the Fire Marshal and Watauga River Keepers on their work with the recent chemical leak into the river.

CLOSED SESSION

At 9:14 A.M., Vice-Chairman Kennedy, seconded by Commissioner Hodges, moved to enter Closed Session to discuss Attorney/Client Matters, per G. S. 143-318.11(a)(3).

VOTE: Aye-5 Nay-0

Vice-Chairman Kennedy, seconded by Commissioner Turnbow, moved to resume the open meeting at 9:52 A.M.

VOTE: Aye-5 Nay-0

ADJOURN

Commissioner Yates, seconded by Commissioner Turnbow, moved to adjourn the meeting at 9:52 A.M.

John Welch, Chairman

ATTEST: Anita J. Fogle, Clerk to the Board

Blank Page

AGENDA ITEM 3:

APPROVAL OF THE AUGUST 15, 2017, AGENDA

Blank Page

AGENDA ITEM 4:

PROPOSED "ROUND UP FOR THE GREENWAY" PROCLAMATION

MANAGER'S COMMENTS:

Ms. Wendy Patoprsty, Middle Fork Greenway Director, will request the Board adopt the attached proclamation designating the month of July 2018 as "Round Up for the Greenway." Participating businesses will request customers to round up their bills with the additional funds to go toward funding the Middle Fork Greenway. The Middle Fork Greenway will be requesting the Towns of Blowing Rock and Boone adopt the proclamation as well.

Board action is required to adopt the attached resolution designating the month of July 2018 as "Round Up for the Greenway."

STATE OF NORTH CAROLINA

WATAUGA COUNTY



A PROCLAMATION DECLARING JULY 2018 ROUND UP FOR THE MIDDLE FORK GREENWAY MONTH

WHEREAS, Watauga County recognizes the initiative to connect Blowing Rock to Boone with a pedestrian and bicycle friendly greenway; and

WHEREAS, communities in the High Country need safe access for people of all ages and abilities to recreate which is beneficial for promoting physical activity, lowers stress and improves emotional health; and

WHEREAS, green corridors along the Middle Fork Greenway filter and buffer run-off to help stabilize the banks of a key tributary of the New River and water supply of the community; and

WHEREAS, greenways provide economic value to communities as shown by studies of projects in the region such as the Virginia Creeper; and

WHEREAS, Blue Ridge Conservancy and High Country Pathways are partnering with Watauga County and the towns of Blowing Rock and Boone to seek state and federal grants which require matching funds.

NOW, THEREFORE, BE IT PROCLAIMED that the Board of Commissioners of Watauga County, North Carolina encourages all High Country businesses to participate in the July 2018 Round Up for the Middle Fork Greenway project to raise private funds to leverage government funding for the construction of the Middle Fork Greenway; and

THEREFORE BE IT FURTHER PROCLAIMED that the Watauga County Board of Commissioners encourage every visitor and citizen patronizing Watauga County businesses to Round Up their bill to the nearest dollar to go toward the Middle Fork Greenway construction.

ADOPTED by the Watauga County Board of Commissioners on this 15th day of August 2017.

	John Welch, Chairman
	Watauga County Board of Commissioners
ATTEST:	
	
Anita J. Fogle, Clerk to the Board	

AGENDA ITEM 5:

NAACP PRESENTATION

MANAGER'S COMMENTS:

Ms. Ingrid Kraus, a member of the Immigrant Justice Committee of the Watauga County NAACP, will present immigrant experiences and request how the Board wishes to respond to the needs and fears of immigrants who live and work in our community.

Blank Page

AGENDA ITEM 6:

PROPOSED AMENDMENTS TO THE ORDINANCE TO GOVERN SUBDIVISIONS AND MULTI-UNIT STRUCTURES

MANAGER'S COMMENTS:

In January of 2017 the Board requested the Planning Board review the Ordinance to Govern Subdivisions and Multi-Unit Structures. The Planning Board presented the recommended changes to the ordinance and a public hearing was conducted on May 16, 2017. After completion of the public hearing the Board recommended the Planning Board further consider the amendments and the questions raised during the public hearing.

The Planning Board's revised proposal is attached for consideration. The proposed amendments as presented in May are in red ink and strikethrough and the subsequent revised amendments are in blue ink.

Board direction is sought in adopting the changes as presented, remand the ordinance back to the Planning Board for further consideration, or schedule a work session with the Planning Board.



WATAUGA COUNTY

Department of Planning & Inspections

331 Queen Street Suite A • Boone, North Carolina 28607

Phone (828) 265-8043 TTY 1-800-735-2962 Voice 1-800-735-8262 or 711 FAX (828) 265-8080

Memorandum

Date: August 10, 2017

To: **Board of Commissioners**

From: Joe Furman

Ordinance to Govern Subdivisions and Multi-Unit Structures

In January, 2017, the Board of Commissioners requested the Planning Board to review the Ordinance To Govern Subdivisions and Multi-Unit Structures, particularly the PUD chapter, in the wake of the Supreme Court ruling regarding the Town of Boone ETJ. Subsequently, the Planning Board presented recommendations of proposed amendments to the Commissioners. Following the May 16, 2017 public hearing on the proposal, the Board referred the subject ordinance back to the Planning Board for further consideration of proposed amendments as well as questions raised at the hearing. The Planning Board's revised proposal is attached along with several other documents. The proposed amendments as they appeared May 16th are indicated in red ink and line-through. Subsequent proposed amendments are indicated in blue ink, and are found on pages 9, 17, 26, 27, 31 and 39. The page 9 proposed amendment results from a change in the General Statutes, included in Session Law 2017-10 that took effect in May. Discussion is included in the attached documents.

Attachments:

- The ordinance
- Planning Board June and July meeting minutes
- June memorandum to Planning Board
- Responses to questions raised during May 16 public hearing
- Green space provision summary
- Slope discussion
- Slope diagram



Ordinance to Govern Subdivisions and Multi-Unit Structures

PROPOSED AMENDMENTS

Adopted April 17, 1985 Amended June 17, 2014 As Amended ______, 2017

TABLE OF CONTENTS

ARTICLE I – TITLE	2
ARTICLE II – AUTHORITY AND ENACTMENT CLAUSE	2
ARTICLE III – JURISDICTION AND PURPOSE	2
ARTICLE IV – INTERPRETATION AND DEFINITIONS	3
ARTICLE V – PLANNING BOARD REVIEW AND LEGAL STATUS PROVISIONS	6
ARTICLE VI – PROCEDURES FOR REVIEW AND APPROVAL OF SUBDIVISIONS	7
ARTICLE VII – GENERAL REQUIREMENTS AND MINIMUM STANDARDS OF DESIGN	15
ARTICLE VIII – PLANNED UNIT DEVELOPMENT	24
ARTICLE IX – INSTALLATION OF PERMANENT REFERENCE POINTS AND IMPROVEMENTS	29
ARTICLE X – REGULATION OF MULTI-UNIT STRUCTURES	30
ARTICLE XI – VARIANCES	33
ARTICLE XII – PENALTIES	34
ARTICLE XIII -AMENDMENTS	35

Appendix A:	Guide for Subdivision Development
Appendix B:	Guidelines for Developing Erosion and Sedimentation Control Plans
Appendix C:	Sedimentation and Erosion Control Plan Checklist
Appendix D:	Ownership/Responsibility Form
Appendix E:	Preliminary Plat Checklist
Appendix F:	Final Plat Checklist
Appendix G:	Subdivision Specifications Checklist
Appendix H:	Method of Defining Slope
Appendix I:	Minor Maintenance Checklist
Appendix J:	Buffering and Screening
Appendix K:	Fire Apparatus Access Roads
Appendix L:	Affordable Workforce Housing Policy
Appendix M:	Developer Authorization Form

ORDINANCE TO GOVERN SUBDIVISIONS AND MULTI-UNIT STRUCTURES

WATAUGA COUNTY, NORTH CAROLINA

AN ORDINANCE ESTABLISHING COMPREHENSIVE SUBDIVISION REGULATIONS AND REGULATIONS FOR MULTI-UNIT STRUCTURES FOR WATAUGA COUNTY, NORTH CAROLINA, AND PROVISION FOR THE ADMINISTRATION, ENFORCEMENT AND AMENDMENT THEREOF.

ARTICLE I - TITLE

This ordinance shall be known and may be cited as the <u>Ordinance to Govern Subdivisions and Multi-Unit</u> Structures for Watauga County, North Carolina

ARTICLE II - AUTHORITY AND ENACTMENT CLAUSE

The County Commissioners of the County of Watauga, pursuant to the authority conferred by Chapter 153A, Article 18, of the General Statutes of the State of North Carolina, do hereby ordain and enact into law these Articles and Sections.

ARTICLE III - JURISDICTION AND PURPOSE

SECTION 30. Jurisdiction

On and after the date of adoption, these regulations shall govern each and every subdivision of land and/or multi-unit structure within Watauga County (hereinafter referred to as the "County") and outside the jurisdiction of any incorporated municipality. However, this ordinance may also regulate territory within the subdivision regulation jurisdiction of any municipality whose governing body by resolution agrees to such regulation provided, however, that any such municipal governing body may, upon one year's written notice, withdraw its approval of these County Regulations, and those regulations shall not have further effect within the municipality's jurisdiction.

SECTION 31. Purpose

The purpose of these subdivision regulations is to guide and regulate the subdivision of land and/or multiunit structures within the county in order to preserve the public health, safety, and welfare. The regulations included herein are designed to insure an adequately planned street system and to avoid hazardous conditions; to avoid overcrowding of the land and extreme concentration of population; to secure safety from fire, panic, and other dangers; to provide for adequate water and sewage systems, schools, parks and playgrounds; to insure against flood damage and soil erosion; to facilitate an orderly system for the design, layout, and use of the land; to insure the proper legal description and monumenting of subdivided land; and to provide for the re-subdivision of large land parcels.

ARTICLE IV - INTERPRETATION AND DEFINITIONS

SECTION 40. Word Interpretations

For the purpose of this ordinance, certain words shall be interpreted as follows:

- 40.01 The word "County" shall mean Watauga County, North Carolina.
- 40.02 The words "County Commissioners" shall mean the Board of Commissioners of Watauga County, North Carolina.
- 40.03 The words "Planning Board" shall mean the Planning Board of Watauga County, North Carolina.
- 40.04 The words "Planning Staff" shall mean the staff of Planning and Inspections Department of Watauga County, North Carolina.
- 40.05 The words "Register of Deeds" shall mean the Register of Deeds for Watauga County, North Carolina.
- 40.06 The words "ordinance", "regulations" and "subdivision regulations" shall mean the Ordinance to Govern Subdivisions and Multi-Unit Structures for Watauga County, North Carolina.
- 40.07 The word "may" is permissive.
- 40.08 The word "shall" is mandatory.
- 40.09 The word "lot" includes the words "plot", "parcel", "tract", or "site".
- 40.10 The word "building" includes the word "structure".
- 40.11 The word "street" includes the words "roads and "highway".

SECTION 41. Definitions

For the purpose of this ordinance, certain words or terms used herein shall be defined as follows:

- 41.01 <u>BUILDING LINES</u>. Lines tangent to the exterior surface of a building and parallel to front, side and rear property lines.
- 41.02 <u>BUILDING SETBACK LINE (MINIMUM)</u>. A line parallel with the property line designating an area bordering the property lines on which no building shall be placed.
- 41.03 <u>CUL-DE-SAC</u>. A short subdivision street having but one end open to traffic and the other end being permanently terminated and a vehicular turn-around provided.
- 41.04 DOUBLE FRONTAGE LOT. A continuous (through) lot which borders two or more streets.
- 41.05 <u>EASEMENT.</u> A strip of land designated by the property owner for a specified purpose and use by the public, a corporation, or persons.

- 41.06 <u>LOT</u>. A portion of a subdivision, or any other parcel of land, intended as a unit for transfer of ownership or for development or both.
- 41.07 <u>OFFICIAL MAPS OR PLANS</u>. Any maps or plans officially adopted by the County Commissioners as a guide to the development of the County.
- 41.08 PLANNED UNIT DEVELOPMENT. (PUD)The planned unit development is a permitted use designed to provide for developments incorporating a single type or a variety of related uses which are planned and developed as a unit. Such development may consist of individual lots or common building sites. Common land must be an element of the plan related to affecting the long-term value of the entire development.
- 41.09 PLAT. A map or plan of a parcel of land which is to be, or has been, subdivided.
- 41.10 <u>PRIVATE DRIVEWAY</u>. A roadway serving three (3) or fewer lots, building sites or other divisions of land and not intended to be public ingress or egress.
- 41.11 <u>ROAD, COUNTY STANDARD</u>. A road constructed and dedicated in accordance with provisions as set forth in Article VII, Section 71, with provisions for private maintenance.
- 41.12 <u>ROAD, STATE STANDARD</u>. A dedicated and accepted public right-of-way for vehicular traffic on which is constructed a road which meets the specifications of North Carolina Department of Transportation, (See Article VII, Section 71).
- 41.13 <u>RIGHT OF WAY</u>. A strip of land designated by the owner or other authority or acquired by other over which other person may legally pass, and on which may be constructed a road or utilities.

41.14 <u>SEWAGE TREATMENT SYSTEMS</u>.

- 41.141 <u>Individual Systems</u>. Sewage treatment and disposal systems designed to serve a single connection utilizing the soil for the subsurface disposal of partially treated or treated sewage effluent. Individual systems with a design capacity of less than 3,000 gallons per day will be designed and approved by the Appalachian District Health Department. Individual systems with a design capacity of 3,000 gallons per day or more will be designed by a professional engineer and approved by the designated state agency or the Appalachian District Health Department, whichever is applicable. Individual systems may be shared upon approval of the appropriate agency.
- 41.142 <u>Non-Discharge Systems</u>. Sewage treatment and disposal systems designed to serve multiple connections utilizing the soil for the subsurface disposal of partially treated or treated sewage effluent. Non-Discharge systems will be approved by the designated state agency.
- 41.143 <u>NPDES Systems</u>. Sewage treatment and disposal systems designed to serve multiple connections discharging into surface waters of the state and subject to the National Pollutant Discharge Elimination System (NPDES) permit program. NPDES systems include those that are owned and operated by the County, a municipality, a sanitary district, a property owners association, utility company and any connections thereto. NPDES Systems will be approved by the designated state agency.
- 41.15 <u>SUBDIVIDER</u>. Any person, firm, or corporation who subdivides or develops any land deemed to be a subdivision.
- 41.16 <u>SUBDIVISION</u>. A "subdivision" shall include all divisions of a tract of land into two or more lots, building sites, (including buildings constructed for rental purposes) or other divisions when any one or more of those divisions are created for the purpose whether immediate or future, of sale or building development, and shall include all divisions of land involving the dedication of a new

street or a change in existing streets; provided, however, that the following shall not be included within this definition nor be subject to the regulations prescribed by this ordinance:

- 41.161 The combination or recombination of portions of previously platted lots where the total number of lots is not increased and the resultant lots are equal to or exceed the standards of the county as shown in this ordinance, and documented with a recorded plat or a map attached to recorded deed(s).
- 41.162 The division of land into parcels greater than (10) acres where no street right-of-way dedication is involved.
- 41.163 The public acquisition by purchase of strips of land for the widening or opening of streets.
- 41.164 The division of a tract in single ownership whose entire area is no greater than two (2) acres into not more than three (3) lots, where no street right-of-way dedication is involved, and where the resultant lots are equal to or exceed the standards of the county as shown in this ordinance.
- 41.165 The division of land solely among members of the same family, which shall include all lineal descendants or ancestors plus brothers, sisters, aunts, uncles, fathers-in-law, mothers-in-law, brothers-in-law, sisters-in-law, nieces, nephews and stepchildren by any method of transfer except where the parties contemplate development for resale, and where the resultant lots are equal to or exceed the standards of the county as shown in this ordinance.
- 41.166 The division of land by court ordered/approved division except where the parties contemplate development for resale.
- 41.17 <u>UNIT</u>. A structure or portion of a structure which is a single, habitable dwelling or single place of business.

41.18 WATER SUPPLY SYSTEMS.

- 41.181 <u>Individual Systems</u>. A well, spring, stream or other source used to supply a single connection.
- 41.182 <u>Community Systems</u>. A water system serving two (2) or more connections and not qualifying as a public water supply (PWS) under North Carolina regulations.
- 41.183 <u>Public Systems</u>. A water system owned and/or operated by the county, any municipality, water district, property owner's association, or utility company that qualifies as a public water supply (PWS) under North Carolina regulations.
- 41.19 WORKING DAYS. Days the Watauga County Administrative offices are open for business.

ARTICLE V - PLANNING BOARD REVIEW AND LEGAL STATUS PROVISIONS

SECTION 50 PLANNING BOARD REVIEW AND APPROVAL.

Pursuant to N.C.G.S. 153A-332 unless otherwise noted, no real property within the jurisdiction of this ordinance shall be subdivided and offered for sale or a plat thereof recorded until a preliminary and final plat have been reviewed and approved by the Watauga County Planning Board as provided hereinafter. Plans of group developments for housing, commercial, industrial, or other uses, or for any combination of uses shall be submitted in the same manner as other plats for review by the Planning Board.

SECTION 51 BUILDING PERMITS.

Approval of the final plat by the Planning Board shall be required before issuance of any building permit for a structure to be erected in a subdivision, except in Planned Unit Developments, or up to two (2) may be issued in any subdivision to the owner/developer only, when the owner is also the developer.

SECTION 52 RECORDING OF PLATS.

No subdivision plat of land within the County's jurisdiction shall be filed or recorded until it has been submitted to and approved by the Watauga County Planning Board or Staff, and until this approval is entered in writing on the face of the plat by the designated representative of the County Planning Board.

SECTION 53 DUTY OF REGISTER OF DEEDS.

The Register of Deeds shall not file or record a plat of a subdivision of land located within the territorial jurisdiction of the County that has not been approved in accordance with these provisions, nor shall the Clerk of Superior Court order or direct the recording of a plat if the recording would be in conflict with this section. No subdivision plat of land within a Public Water Supply Watershed shall be filed or recorded by the Register of Deeds until it has been approved in accordance with the provisions of Watauga County's Watershed Protection Ordinances. Likewise, the Clerk of Superior Court shall not order or direct the recording of a plat if the recording of such plat would be in conflict with the watershed protection ordinances.

SECTION 54 SEVERABILITY.

Should any section or provision of this ordinance be decided by the courts to be unconstitutional or invalid, such decision shall not affect the validity of the ordinance as a whole or any part thereof other than the part so declared to be unconstitutional or invalid.

SECTION 55 EFFECTIVE DATE.

This ordinance shall take effect and be in force from and after its enactment the 17th day of April, 1985.

SECTION 56 RELATIONSHIP TO EFFECTIVE CHANGES IN THE ORDINANCE.

It is not intended that this ordinance will in any way repeal, annul, or interfere with any valid permits or approvals which were legally issued under previous ordinances for the use or development of land or structures. In addition, future changes in this ordinance shall not repeal, annul, or interfere with any valid permits or approvals issued pursuant to this ordinance prior to said changes. This provision shall include approved master plans for phased developments. If the density in the approved master plan is not increased, any plats and extensions thereof shall be subject to the ordinance under which the original master plan was approved.

ARTICLE VI - PROCEDURES FOR REVIEW AND APPROVAL OF SUBDIVISIONS

SECTION 60. Plat Required on Any Subdivision of Land.

Pursuant to N.C.G.S. 153A-330, a final plat shall be prepared, approved, and recorded pursuant to the provisions of this ordinance whenever any subdivision of land takes place. Prior to recording, such plat shall be approved pursuant to Article V. To secure such approval, the subdivider shall follow the procedures established in this Article as applicable.

SECTION 61. <u>Submission of Preliminary Plat.</u>

A preliminary plat meeting the requirements of this ordinance shall be submitted for review and shall be approved by the Planning Board before any improvements or land disturbing activities are made in a subdivision. One(1) copy of this plat shall be submitted to the Planning Staff at least two (2) weeks before the meeting of the Planning Board at which time it is to be reviewed. Prior to the meeting and subsequent to staff review, eight (8) copies along with the plat fee as specified in Section 61.01 shall be submitted.

A Developer Authorization Form (Appendix M) must accompany the Preliminary Plat application when the application is made by person(s) other than the land owner(s).

The Planning Staff shall provide that the following agencies be given an opportunity to make recommendations concerning an individual subdivision plat before the plat is approved: Appalachian District Health Department, Department of Transportation, County School District. The Planning Staff shall transmit copies of the plat to those agencies and others upon their request.

The Planning Board shall review the preliminary plat and negotiate with the subdivider for identify any changes required in order that the subdivision may comply with the provisions of this ordinance. and for such other changes as may be found desirable. The Planning Board shall take formal action on the preliminary plat at the first regular meeting date (Normally the 3rd Monday evening of each month) after receipt of the plat. Within five (5) days after its action on the plat, the Staff shall notify the subdivider by letter indicating the action taken.

After receiving approval of the preliminary plat by the Planning Board and the erosion control plan by the staff (and not before that time), the subdivider may proceed to construct the proposed road and other improvements in accordance with the requirements of this ordinance and as shown on the approved preliminary plat.

61.01 Fees. The developer shall pay an inspection fee of an amount specified from time to time by the Watauga County Commissioners. Half of said fee shall be paid at the time of submission of the preliminary plat (the fee shall be paid before the plat will be placed on the Planning Board meeting agenda); the remainder shall be paid at submission of the final plat.

For a planned unit development the developer shall pay an inspection fee at the rate provided above for each structure in the development. No fees are required for master plan review.

SECTION 62. <u>Specifications for Preliminary Plat.</u>

The preliminary plat shall be at a scale of one-hundred (100)feet to one (1) inch or larger and shall be on a sheet, 18" x 24". However, if the size and shape of the property is such that a sheet 18" x 24" will not accommodate the entire tract, a sheet not larger than 24" x 36" may be used, and in unusual circumstances may be at a scale of no smaller than 1"=200'. In addition, the developer shall provide one (1) reproducible 11"x 17" or smaller copy of the plat.

The following information shall be required as applicable:

- 62.01 A sketch vicinity map showing the relationship of the proposed subdivision with the surrounding area.
- 62.02 The location of existing property lines, streets, buildings, water courses, transmission lines, sewers, bridges, and water mains, city and county lines (if adjoining) and any public utility easements.
- 62.03 Boundaries of the tract shown with distances and approximate acreage.
- 62.04 Evidence of access right-of-way from state road.
- 62.05 Names of adjoining property owners and/or subdivisions.
- 62.06 Zoning classification, if any, both on the land to be subdivided and on adjoining land.
- Proposed streets, street names, rights-of-way, roadway widths, approximate grades, curve radiuses, and proposed drainage facilities.
- 62.08 Other proposed rights-of-way or easements showing locations, widths and purposes.
- 62.09 Proposed lot lines, lot numbers, and approximate area. Statement that all lots will comply with the Subdivision Regulations.
- 62.10 Proposed minimum building set back lines.
- 62.11 Proposed utility layouts (sewer, water, electricity) showing connections to existing systems or plans for central water system or package sewage system, or designation for individual water and sewage.
- 62.12 Proposed parks, open spaces, or any other public areas.
- 62.13 Name of owner, developer, engineer and registered surveyor.
- 62.14 Title, date, north point, and graphic scale.
- 62.15 Statement of intended use of the lots (single or multi-family).
- 62.16 Evidence of N.C.D.O.T. driveway connection permit, if applicable, shall be submitted prior to preliminary plat approval. commencement of construction.
- 62.17 When an area covered in the plan includes or abuts a water area (stream, river or lake) the following additional information is required:
 - 62.171 Relationship with floodway and flood plain as delineated by the county floodway boundary and flood insurance rate maps.
 - 62.172 Any proposed dock lines beyond which no dock structure may be constructed.
 - 62.173 Methods of providing ingress and egress from uplands to water area.
 - 62.174 Names of the owners of the water area.
- 62.18 A soil erosion control plan (3 copies) shall be submitted to the Planning Staff. Grading shall not commence until the erosion control plan is reviewed and approved by the Planning Staff and the

- Soil and Water Conservation District and a grading permit is issued. See appendix B D for further detail.
- 62.19 If road (s) are to be "county standard", the developer shall maintain the road(s) until such time as a property owners association assumes maintenance. Prior to final plat approval, the developer shall comply with Section 71.011 concerning recording of property owners association road maintenance provisions.

SECTION 63. Minor Subdivisions

- 63.01 Procedures set forth here for handling applications for approval of minor subdivisions are intended to simplify processing of routine small subdivisions with due regard to protection of the public interest.
- 63.02 For the purpose of these regulations, a minor subdivision is defined as any subdivision requiring no variances and consisting of not more than ten (10) lots. One phase of a phased development cannot be considered a minor subdivision unless the entire development is not more than 10 lots.
- After January 1, 2006, all new divisions of land shall comply with all of the requirements of this ordinance, with the exception of the following:. The division of one (1) lot or tract out of a larger tract will be allowed provided 1) the new lots meet the size, dimensional, and setback requirements of this or any applicable ordinance; 2) no public street or road dedication or change in existing public streets or road is involved; 3) the original lot or tract was created prior to January 1, 2006 and is over ten (10) acres in size; or 4) if the original tract is less than ten (10) acres, it shall have been created prior to June 15, 1973, or be otherwise exempt from this ordinance; 5) only one (1) such division shall be allowed from the original tract without total compliance with this ordinance.
- The Watauga County Planning Staff shall review the preliminary plat of each minor subdivision and shall find that it either is or is not a minor subdivision and shall find that it either does or does not meet the requirements of this ordinance. Said findings shall be stated in writing and recorded in the records of the Planning Board. Based upon said findings the Staff shall either approve, not approve, or approve conditionally the proposed minor subdivision.
- A decision by the Planning Staff shall be made within fifteen days of submission of the proposed minor subdivision to the Staff and the decision of the Staff is subject to appeal by the subdivider to the Planning Board which must act on appeals at its next regular meeting.
- A final plat shall be submitted to the Watauga County Planning Staff for consideration and approval before the conveyance of any of the property or the recording of the plat.
- The County may require only a plat for recordation for the division of a tract or parcel of land in single ownership if all of the following criteria are met:
 - (1) The tract or parcel to be divided is not exempted under Section 41.162 of this ordinance.
 - (2) No part of the tract or parcel to be divided has been divided under this subsection in the 10 years prior to division.
 - (3) The entire area of the tract or parcel to be divided is greater than five acres.
 - (4) After division, no more than three lots results from the division.
 - (5) After the division, all resultant lots comply with all of the following:
 - a. Any lot dimension size requirements of the applicable land-use regulations, if any.
 - b. The use of the lots is inconformity with the applicable zoning requirements, if any.
 - c. A permanent means of ingress and egress is recorded for each lot.

SECTION 64. <u>Phased Developments.</u>

If a developer proposes that a subdivision (including PUD's) will be constructed in phases, the following procedure shall apply.

- A master plan showing the entire proposed subdivision and the phases of development, proposed density, proposed type and location of utilities, and proposed development timetable shall be submitted to the Planning Board for approval.
- Each phase of development shall be preceded by submission and approval of a preliminary plat as outlined in Section 62 unless such plat submission is waived by the Planning Board. The master plan may be submitted prior to or simultaneously to submission of the preliminary plat for the first phase of development.
- As each phase is completed, a final plat must be submitted and approved for that phase as outlined in Sections 65 and 66.
- 64.04 Approval of the master plan need not be renewed unless density increases are proposed.

SECTION 65. Submission of Final Plat.

Unless a final plat is submitted to the Planning Board within eighteen (18) months from the date on which the preliminary plat was approved, such action on the preliminary plat shall become void and of no effect, and will necessitate the resubmission of the preliminary to the Planning Board for consideration, except in the case of preliminary plats for Planned Unit Developments, which do not expire. One (1) copy of this plat shall be submitted to the Planning Staff at least two (2) weeks before the meeting of the Planning Board at which time it is to be reviewed. Prior to the meeting and subsequent to staff review, eight (8) copies along with the plat fee as specified in Section 61.01 shall be submitted. Roads and lots shall be clearly marked in the field upon submission of the final plat.

65.01 <u>Final Plat</u>. The final plat shall be drawn on reproducible mylar. The final plat shall constitute only that portion of the approved preliminary sketch plan which the subdivider proposes to record provided that such portion conforms to all requirements of this ordinance. All final plats shall be on sheets with overall measurements of 18" x 24" and shall be on a scale no smaller than 1" = 100'. In addition, the developer shall provide one (1)reproducible 11"x 17" or smaller copy of the plat.

The final plat shall show as applicable:

- 65.011 A sketch vicinity map showing the location of the subdivision in relation to the surrounding area.
- 65.012 The right-of-way lines and easements of all streets and roads, and access right-of-way to state road.
- 65.013 Lot lines and lot numbers showing bearings and distances, and lot sizes. All dimensions should be to the nearest one-hundredth (0.01) of a foot and angles to the nearest minute.
- 65.014 Minimum building setback lines. (Show typical lot setback; not required of all lots.)
- 65.015 Relationship with floodway and flood plain as delineated by the county floodway boundary and flood insurance maps.

- 65.016 Sufficient data to determine readily and reproduce on the ground the location, bearing and length of every street line, lot line, boundary line, and block line whether curved or straight.
- 65.017 Accurate location and description of all monuments and markers and block tie lines.
- 65.018 The names and locations of adjoining subdivisions and streets, and the location and ownership of adjoining un-subdivided property, including water areas.
- 65.019 Title, date, name, and location of subdivision, graphic scale, and true north point.
- 65.020 Name of owner, developer, surveyor, engineer and land planner.
- Reservations for easements, and areas to be dedicated to public use or sites for other than residential use shall be shown on the plat with notes stating their purposes.
- 65.022 One of the following statements:

Drinking water source to be individual or shared wells (not a community or public water supply). Wastewater disposal method to be septic tanks. Individual lots have/have not been approved by Appalachian District Health Department for septic system.

OR

Drinking water source to be a public water supply (name system if to be connected to existing system, or indicate proposed new supply). Wastewater disposal method to be septic tanks. Individual lots have/have not been approved by Appalachian District Health department for septic system.

OR

Drinking water source to be a community water system (name system if to be connected to existing system, or indicate proposed new supply). Wastewater disposal method to be septic tanks. Individual lots have/have not been approved by Appalachian District Health Department for septic system.

OR

Drinking water source to be individual or shared wells (not a community or public water system). Wastewater disposal method to be NPDES sewer (name system if to be connected to existing system, or indicate proposed new system).

OR

Drinking water source to be a public water supply (name system if to be connected to existing system, or indicate proposed new supply). Wastewater disposal method to be NPDES sewer (name system if to be connected to existing system, or indicate proposed new system).

OR

Drinking water source to be a community water supply (name system if to be connected to existing system, or indicate proposed new supply). Wastewater disposal method to be NPDES sewer (name system if to be connected to existing system, or indicate proposed new system).

- 65.023 Location and size of culverts/ drainage facilities.
- 65.024 Density in units per acre if PUD.
- 65.025 Variances granted, if any.
- 65.026 Reference shall be made on final plat to deed book and page number of recorded Restrictive Covenants and/or Road Maintenance Agreement.
- The following certificates shall be shown on the final plat as applicable:

65.031 Certificate of Ownership and Dedication

I (We) hereby certify that I am (we are) the owner(s) of the property shown and described here on, that the property is within the regulatory jurisdiction of Watauga County, and that I (we) hereby adopt this plan of subdivision with my (our) free consent, establish all lots, and dedicate all streets, alleys, walks, parks, easements, right-of way, and other open spaces to public or private use as noted.

DATE	OWNER

65.032 Certificate of Accuracy

"The undersigned surveyor, being d	luly sworn, deposes and says tl	hat the plat upon which this
certificate appears was prepared i	n accordance with N.C.G.S.47	7-30 as amended, is in all
respects correct according to the be	est of his knowledge and belief,	and was prepared from an
actual survey made by him on the _	day of	20, with
maximum linear error of closure of _		_ and a maximum field error
of angular closure of	•	
65.0321 (may be combined with 65	.032)	

Pursuant to N.C.G.S. 47-30, the surveyor shall certify to one of the following.

- a. That this survey creates a subdivision of land within the area of a county or municipality that has an ordinance that regulates parcels of land;
- b. That this survey is located in a portion of a county or municipality that is unregulated as to an ordinance that regulates parcels of land;
- c. Any one of the following:
 - 1. That the survey is of an existing parcel or parcels of land and does not create a new street or change an existing street;
 - 2. That the survey is of an existing building or other structure, or natural feature, such as a watercourse; or
 - 3. That the survey is a control survey.
- d. That this survey is of another category, such as the recombination of existing parcels, a court ordered survey, or other exception to the definition of subdivision;
- e. That the information available to the surveyor is such that the surveyor is unable to make a determination to the best of the surveyor's professional ability as to provisions contained in (a) through (d) above.

65.033 Certificate of the Approval of Water and Sewage System

for installation, in	at the water supply and sewage disposal utility system installed, or proposed each lot of the subdivision entitledquirements of the undersigned agency(ies), and are hereby approved as
DATE	APPALACHIAN DISTRICT HEALTH DEPARTMENT
NC PUBLIC WAT	ER SUPPLY SECTION
NC DEPT. OF EN	VIRONMENT AND NATURAL RESOURCES
65.034 <u>Certification</u>	of the Approval of Streets and Utilities
acceptable manne the amount of \$) that streets, utilities and other improvements have been installed in an er and according to County specifications in the subdivision entitled or (2) that a security guarantee in or cash in the amount of \$ has been ounty to assure completion of all required improvements in case of default.
DATE	WATAUGA COUNTY AUTHORIZED REPRESENTATIVE
65.035 Certificate of	of Approval of Recording.
Subdivision Regulariances, if any, plat and that it has	nat the subdivision plat shown hereon has been found to comply with the plations of Watauga County, North Carolina, with the exception of such as are noted in the Minutes of the Planning Board and are recorded on the as been approved by the Watauga County Planning Board at their regular for recording in the office of the County Register of Deeds.
DATE	WATAUGA COUNTY AUTHORIZED REPRESENTATIVE
	of Approval of Recording. can be combined with 65.035 or 65.040)
approved by the	lat shown here on complies with the Watershed Protection Ordinance and is Watauga County Planning Board or Staff (choose which is applicable) for egister of Deeds Office.
DATE	WATAUGA COUNTY AUTHORIZED REPRESENTATIVE
NOTICE: This pro restrictions may a	operty is located within a Public Water Supply Watershed – development pply.
65.037 Certificate of	of Approval and Acceptance of Dedications
I,	, the Authorized Representative of Watauga
County, North Ca	rolina, do certify that Watauga County approved of this plat or map and has dication of the streets, easements, right-of-way, and public parks shown

thereon, but assume no responsibility to open or maintain the same until, in the opin governing body of Watauga County it is in the public interest to do so.	ion of the
DATE WATAUGA COUNTY AUTHORIZED REPRESE	 NTATIVE
65.038 Certification of Approval of N.C.D.O.T Division of Highways	
NCDOT DIVISION OF HIGHWAYS PROPOSED SUBDIVISION ROAD CONSTRUCTION STANDARDS CERTIFICATION	
APPROVED DISTRICT ENGINEER DATE (or as otherwise specified by D.O.T.)	
65.039 Certificate of Exemption	
I hereby certify that the plat shown here on is exempt from the Watauga County Ord Govern Subdivisions and Multi Unit Structures pursuant to Sectionordinance. No approval is required.	
DATE WATAUGA COUNTY AUTHORIZED REPRESENTATIVE	E
65.040 Certificate of Approval of Minor Subdivision	
I hereby certify that the subdivision plat shown hereon has been found to comply Subdivision Regulations of Watauga County, North Carolina. It has been approved a subdivision as defined in Section 63 of the Subdivision Regulations for recording in of the County Register of Deeds.	is a mino
DATE WATAUGA COUNTY AUTHORIZED REPRESENTATIV	E
(NOTE: Authorized representatives shall be the Director of Planning and Inspections Property Development Coordinator II, and in their absence, the Chairman and Vice Clof the Planning Board.)	
ON 66. APPROVAL OF FINAL PLAT.	

SECTION

Upon receipt of the final plat, the Planning Board and Staff shall review it for compliance with the provisions of the ordinance. The Planning Board may approve the plat in whole or in part, or subject to modifications. Failure of the Planning Board to take formal action on the final plat after receipt of the plat at least two (2) weeks prior to the regular meeting date(3rd Monday evening of each month) shall be deemed approval of submitted plat. (The regular meeting may be postponed, but for no more than one (1) week.) The approval of the final plat by the Planning Board shall be on the condition that such plat be recorded in the office of the Register of Deeds within one (1) year after such approval. The original tracing of the final shall be made available by the subdivider for authentication when the Planning Board takes final action approving the plat.

- The developer shall pay an inspection fee of an amount specified from time to time by the Watauga County Commissioners. Half of said fee shall be paid at the time of submission of the preliminary plat; the remainder shall be paid at submission of the final plat. Fees shall be paid before the plat will be placed on the Planning Board meeting agenda.
- For a planned unit development the developer shall pay an inspection fee at the rate provided above for each structure in the development. No fees are required for master plan review.

SECTION 67. Appeals

If either a preliminary or final plat is not approved by the Planning Board, the subdivider may appeal his case to the Watauga County Board of Commissioners within 30 days, by submitting written notice of appeal to the County Manager's Office. The notice of appeal shall state the grounds for the appeal. The County Manager shall schedule a hearing for the next regular Board of County Commissioners' meeting (provided the appeal is received prior to the meeting agenda deadline) and notify the appellant of this meeting. The Board of Commissioners shall render a decision affirming, reversing, or modifying the decision of the Planning Board.

A decision of the Board of Commissioners on an application for Appeal may be appealed to the Watauga County Superior Court by an aggrieved party. Such appeal shall be in the nature of certiorari and must be filed within thirty (30) days of the filing of the decision with the Clerk to the Board.

SECTION 68. Advisory Opinion.

A subdivider is encouraged to submit a sketch to the Planning Staff prior to submission of a preliminary plat if s/he wishes to ascertain the feasibility of development of his property.

ARTICLE VII - GENERAL REQUIREMENTS AND MINIMUM STANDARDS OF DESIGN

SECTION 70. General Requirements.

The subdivider shall observe the following general requirements and principles of land subdivision.

- 70.01 <u>Suitability of Land</u>. Land which has been determined by the Watauga County Planning Board on the basis of engineering and/or other studies prepared by licensed professionals to pose an ascertainable danger to life or property by reason of its unsuitability for the use proposed shall not be platted for that purpose, unless and until the subdivider has taken the necessary measures to correct said conditions and to eliminate said dangers.
 - 70.011 Land subject to flooding may be considered unsuitable for building development. The decision by the Planning Board shall be based on flooding history of the area and survey information furnished by Federal Emergency Management Agency (FEMA) as delineated on the Watauga County Floodway Boundary and Flood Rate Insurance Maps. Subdivision developments shall comply with the Watauga County Flood Damage Prevention Ordinance.
 - 70.012 Generally, property which has a natural cross slope of fifty (50) percent or more is considered unfeasible for subdivision development. Any variance beyond a fifty (50) percent slope shall require the approval of the Planning Board. See Appendix H for method of defining average cross slope
- 70.02 Conformity to Existing Plans. All proposed subdivisions shall conform to any adopted plans for the county and to any applicable regulations of any existing County Zoning Ordinance. Whenever a tract to be subdivided embraces any part of a state maintained road, as designated on any officially adopted plan, such part of such public right-of-way shall be platted by the subdivider in the location and at the width indicated by said plan and provisions of this ordinance.

- 70.03 <u>Driveway Connection Permit.</u> A driveway connection permit issued by NC Department of Transportation shall be obtained. A Traffic Impact Analysis shall be required from the applicant under the following circumstances, unless the Planning Staff and NCDOT concur that one is unnecessary:
 - (1) The development proposes to have access to any public road at a location where sight distance in any direction along the road is less than 500 feet; or
 - (2) The development proposes access onto a public road that does not have a paved width of at least 18 feet; or
 - (3) The development proposes access to a public road with current NCDOT traffic counts that are 85% of capacity shown in the most recent Watauga County Comprehensive Transportation Plan and based upon ITE trip generation rates is projected to generate 1,500 or more weekday trips; or
 - (4) The Planning Staff determines that the proposed project will have a potential negative impact on the public road system due to the size of the project or existing transportation system or determines that there are safety concerns with the driveway location and design. If a traffic impact analysis is performed and that analysis concludes that improvements are required to the transportation system, the applicant may be required to complete those improvements in connection with the project as a condition of issuing a permit. Unless an agreement is executed by the County in which the time for the improvement is specified, the improvement shall be completed prior to issuance of final plat approval.
- 70.04 Coordination and Continuation of Streets. The proposed street layout within a subdivision shall be coordinated with the existing street system of the surrounding area and where possible, existing principle streets shall be extended.
- Access to Adjacent Properties. Where, in the opinion of the Planning Board it is necessary to provide for street access to an adjoining property, proposed streets shall be extended by dedication to the boundary of such property and a temporary turnaround shall be provided. This provision shall apply only to roads which will be state maintained (dedicated to the public).
- Access Right-of-Way. Where a right-of-way, less than forty-five (45) feet, which provides access to property proposed for subdivision had been granted prior to June 15,1973, and the developer presents proof in writing that s/he cannot feasibly obtain a forty-five (45) foot right-of-way to the property then s/he may be permitted to develop the property provided s/he secure at least a thirty (30) foot right-of-way into the property proposed for subdivision. If the right-of-way is less than thirty (30) feet, the Planning Board may grant a variance for development provided that the road width will meet county standards. Less-than-county-standard-width may be permitted under extreme circumstances in the judgment of the Planning Board, provided the access right-of-way is no greater than 300 feet in length and there are no view obstructions from either end of the access. Roads providing access to subdivisions shall meet the same standard as the roads

within the subdivision unless a variance specifying otherwise is granted by the Planning Board. In all cases where less than a forty-five (45) foot right of-way is used for access to a subdivision, this fact shall be contained in the disclosure statement and shown on the final plat as specified in Subsection 65.012. For purposes of this section, access road shall not include any state-maintained road. When an access road passes by an existing structure, the subdivision developer shall make efforts to protect the structure(s) from visual, noise, stormwater and other impacts potentially caused by the access road.

- 70.07 <u>Large Tracts or Parcels</u>. Where land is subdivided into larger parcels than ordinary building lots, such parcels should be arranged so as to allow for the opening of future streets and logical further re-subdivisions.
- 70.08 Marginal Access Streets. Where a tract of land to be subdivided adjoins a principal arterial street or a major arterial street, the subdivider may be required to provide a marginal access street parallel to the arterial street or reverse frontage on a minor street for the lots to be developed adjacent to the arterial. Where reverse frontage is established, private driveways shall be prevented from having direct access to the expressway.
- 70.09 Lots. All lots shall front, except as provided in Section 72.016, with a minimum of forty (40) feet on a dedicated through street; thirty (30) feet on cul-de-sacs. Double frontage lots shall be encouraged where terrain necessitates double frontage for reasonable access to property.
- 70.010 <u>Street Names</u>. Proposed streets which are obviously in alignment with existing streets shall be given the same name. In assigning new names, the provisions of the Ordinance Establishing Names For Public And Private Roads In Watauga County shall apply. Street names shall be subject to the approval of the Planning Staff.
- 70.10 Name of Subdivision. The name of a subdivision shall not duplicate nor closely approximate the name of an existing subdivision within the county.
- 70.11 Natural Assets. In any subdivision due consideration will be given to preserving natural features such as trees, ponds, streams, rivers, lakes and for any historical sites which are of value not only to the subdivision but to the county as a whole.
- 70.12 <u>Erosion Control</u>. In order to prevent soil erosion and sedimentation of streams, springs, flat water bodies, or other drainage networks, the subdivider shall retain the natural vegetation cover wherever possible. Further, land cleared of the natural vegetation shall be reseeded or replanted with an appropriate vegetative cover which shall be approved by the Planning Staff and Soil and Water Conservation District. In all cases of street construction, or land disturbing activity of one half (1/2)acre or more, the subdivider shall comply with the Watauga County Soil Erosion Control Ordinance. In addition, the grading plan and specifications controlling execution of land-disturbing activities shall adhere to the following standards:
 - A. Maximum cut slopes shall be 2H: 1V.
 - B. Maximum fill slopes shall be 2H: 1V. Innovative designs exceeding the slope standards specified herein may be approved when accompanied by a site-specific subsurface investigation, report and recommendation performed by a registered professional engineer competent in geotechnical engineering. In any event, aAII grades shall be sloped to drain surface water away from buildings, pavements, slopes and structures, as applicable.

Also see appendix B-D for further detail.

- 70.13 Storm Water Drainage. The subdivider shall provide an adequate drainage system for the proper drainage of all surface water. The design of such a system shall be subject to the approval of the Planning Staff.
 - 70.131 No surface water shall be channeled or directed into a sanitary sewer.
 - 70.132 Where feasible, the subdivider shall connect to an existing storm drainage system.
 - 70.133 Where an existing storm drainage system cannot feasibly be extended to the subdivision, a surface drainage system shall be designed to protect the proposed development and adjoining property from water damage.
- 70.14 <u>Proposed Water and Sewage Systems</u>. The preliminary subdivision plat must be accompanied by satisfactory evidence as to the proposed method and system of water supply and sanitary sewage collection and disposal.
 - 70.141 Where the system is to be connected to the system owned and operated by the Towns of Boone, Blowing Rock, Beech Mountain, Seven Devils, or any associated sanitary district, or any sanitary facility of Watauga County, but not constructed by the municipalities or county, the preliminary subdivision plat shall be accompanied by a letter of approval from the proper official representing the owner of the existing system to which the proposed system is to be connected. After preliminary approval but prior to installation of a public water or sewer system, the developer shall present to the Planning Board plans for the proposed system, prepared by a registered engineer and approved by the proper official representing the owner of the system to which the proposed system is to be connected, and by the designated state agency.
 - 70.142 Where community water/sewer systems are proposed, the preliminary plat shall be accompanied by a letter of approval from the proper official of the designated state agency or the Appalachian District Health Department, whichever is applicable. The developer shall note the type of systems to be utilized on the preliminary and final plat and shall record with the Watauga County Register of Deeds an instrument setting forth provisions for the establishment of a property owner's association for the purpose of assessing dues for maintenance of the community systems by purchasers of property which will be served within the development. The developer shall maintain community systems at least until such time that the property owner's association assumes maintenance.
 - 70.143 Where the proposed system does not contemplate the use of facilities owned and operated by any of the above, the developer shall note on the preliminary and final plat that each lot shall have an individual water supply and sewage disposal facility to be approved by the Appalachian District Health Department. The developer shall note further which lot(s) have or have not received prior approval for septic tank use by the Appalachian District Health Department.
- 70.15 <u>Cemeteries</u>: Where a subdivision plat encompasses an existing cemetery whether active or abandoned the subdivider shall provide permanent access to the cemetery.

SECTION 71. Design Standards for Streets

The design standards for subdivision streets shall meet either the minimum construction standards for secondary roads as required by the N.C. Department of Transportation or the minimum construction requirements for county standard roads. When state standards are to be met, the developer shall submit proposed road specifications for the approval of the local Department of Transportation office prior to submitting a preliminary plat. It is recommended that subdivision roads be constructed to meet D.O.T. requirements in all areas where terrain is suitable for D.O.T. approval.

- 71.01 County Standard Roads. County standards may be utilized under the following conditions:
 - 71.011 Prior to the recording of the final plat, the developer shall record a Declaration of Restrictions and/or approved Road Maintenance Agreement having provisions for the establishment of a property owner's association for the purpose of assessing dues for road maintenance. The developer shall maintain the road at least until such time that the property owner's association assumes maintenance.
 - 71.012 County standard roads shall be maintained to the original graveled or paved width.
 - 71.013 The Planning Staff may perform periodic inspections to insure that the roads are being maintained to the required width.
- 71.02 Design Requirements for County Standard Roads.
 - 71.021 Right-of-Way Width. Right of way width for County standard roads shall be not less than forty-five (45) feet.
 - 71.022 <u>Width of Road.</u> Graded width of road bed including ditch and shoulder areas shall have a minimum width of twenty five (25) feet. This amount may be reduced pursuant to Section 71.024.
 - 71.023 <u>Stoned or Paved Area</u>. Road travel area may be either stoned or paved, and shall have a minimum width of twenty (20) feet.
 - 71.0231 Where stone is used, it shall be "crusher-run" or DOT approved "ABC" stone compacted to a minimum of four (4) inches. In locations where soil conditions require additional stone to attain a stable road bed, the developer shall add the required amount of stone before attaining approval of the final plat.
 - 71.0232 If the developer elects to pave county standard roads, s/he shall meet requirements of the State Department of Transportation pertaining to stone base and top surface.
 - 71.0233 In the case of roads which were approved and for which construction began prior to the adoption of the 20-foot width requirement on May 15, 2012 the Planning Board may allow 18-foot road width provided the Board determines the following:
 - a) the subject road received a preliminary plat approval prior to May 15, 2012, and
 - b) the road was substantially completed to the formerly-required 18 foot width, and
 - c) it is impractical from an engineering or environmental perspective to increase the width to 20 feet. Examples include, but are not limited to: 1)underground utilities have been placed in the road right-of-way, 2) cut and fill slopes have been stabilized and additional grading would unnecessarily affect the slopes, and 3) the subject road segment is the final segment of an existing road.
 - 71.024 Shoulder Areas and Ditches. Shoulder area on cut side shall be a minimum of four (4) feet in width and shall provide a drainage ditch of adequate size to accommodate storm water run-off based on terrain and location. Shoulder width on fill side shall be a minimum width of three (3) feet. In locations where cuts are required on both sides of the road, drainage ditches and shoulders shall occupy approximately three and one-half (3 1/2) feet wide on each side. The Planning Staff may recommend shoulder design which differs from the above during site inspection and depending upon terrain and cut and fill. In addition, the staff may approve a reduction in shoulder area on the ditch side of up to one and one-half (1 1/2) feet where the road is paved and "roll type" curb and gutter is used. The total reduction in shoulder area could be three (3) feet if there is a ditch on both sides. This reduction is dependent upon adequacy of this design to handle runoff as calculated by the erosion control plan.

71.025 <u>Road Grades</u>. Maximum grade shall be fifteen (15) percent. A variance up to eighteen (18) percent may be granted by the Planning Board in extreme cases where terrain prohibits a lesser grade to attain access to a nearby area, if in the opinion of the Planning Board such variance will not create a hazardous or destructive condition. In no case shall a variance be granted for road grades exceeding eighteen (18) percent.

In addition, for any road containing grade(s) exceeding fifteen (15) percent, the entire road network shall be paved unless deemed unnecessary by the Planning Board in considering the variance. The Planning Board may require the placement of safety barriers on curves of such roads. The Planning Board shall also require a slope stake road profile for roads (or portions of roads where practical) with grade(s) fourteen (14) to eighteen (18) percent subsequent to preliminary plat approval. Certification of road grade by a NC licensed surveyor shall be required when deemed necessary by the Planning Board or Staff.

71.026 <u>Culverts and Drainage</u>. Culverts shall be of adequate size to discharge storm water from any given area depending upon terrain and location. Minimum culvert size shall be eighteen (18) inches (may be reduced at the discretion of the Planning Staff) inside diameter and shall be located and installed as recommended by the project engineer or as recommended by the Planning Staff.

71.0261 Culverts may be made of any NCDOT approved material and design and shall be installed on a constant grade of a sufficient degree to insure proper drainage and a minimum danger of becoming clogged with debris or mud.

71.0262 All culverts shall have a minimum cover of twelve (12) inches of well compacted earth. The first six (6) inches of earth surrounding the culvert shall be free of stones larger than two (2) inches square.

71.027 <u>Curve Radius</u>. All curves in county standard roads shall have a radius of no less than thirty five (35) feet.

71.028 <u>Bridges</u>. Proposed bridges which will be part of a county standard road or bridges used by more than one house, townhouse or duplex shall be constructed and maintained in accordance with AASHTO HB-17 and designed to accommodate two (2) lanes of traffic unless a variance for a one (1) lane bridge is granted by the Planning Board. Factors to be considered by the Board in deciding upon such variances are: (1) environmental impact of a one (1) lane bridge as opposed to a two (2) lane bridge; (2) density (number of houses to be served by bridge); (3) traffic flow (one lane bridges should not be placed so as to cause traffic to back up onto a major thoroughfare).

In any event, bridges serving more than one house, townhouse or duplex shall be permitted and constructed to meet NC Department of Transportation specifications, except that the width may be reduced to twenty (20) feet. Confirmation that bridges meet such specifications may be provided by either Department of Transportation engineer or a registered private engineer. In addition, one-lane bridges shall include gravel or paved turnouts on each side of the bridge(s) to provide access to the water body for fire-fighting equipment where feasible. Developers proposing bridges should request an advisory opinion from the Planning Staff to assist in designing appropriate and adequate bridges. Private bridges shall be maintained by the developer or property owners association. Suggested maintenance procedures are found in Appendix I. It is recommended that these or similar procedures be adopted as an annual procedure.

71.029 <u>Cul-de-sacs</u>. Turn-around right-of-way width shall be a minimum of one hundred (100)feet in diameter for round-design cul-de-sacs; the travel surface shall be a minimum of seventy (70) feet in diameter. Provided, however, that if terrain prevents construction of a round-

design cul-de-sac, "tee" and "y" types of turn-arounds may be constructed; right-of-way shall be forty-five (45)feet in width; travel surface shall be eighteen (18)feet. See Appendix K for drawings.

- 71.030 <u>Turnarounds</u>. County standard roads shall be provided with turnarounds located as near as practical to the first 1000 foot point and each 1000 foot point thereafter, but not to vary by more than 100 feet longer. Road right-of-way shall be established so as to encompass turnarounds.
- 71.031 Property Lines - Concerning County Standard Roads. Roads which are to have a forty-five (45) foot right-of-way may also have the property line located along and with the centerline of the road with a twenty-two and one-half (22 1/2) foot road right-of-way measured from the centerline to each side of the road. If this method is used it shall be clearly indicated on the plats and incorporated in all deed conveyances. If the developer elects, s/he may place property line(s) twenty-two and one-half (22 1/2) feet from the centerline of the road(s) thereby providing a forty-five (45) foot right-of way.
 - 71.0311 Property line markers (iron rod, granite, or concrete monument) shall be placed on the side property lines at a point measured twenty-two and one-half (22 1/2) feet from the center of the road where a forty-five (45) foot right-of-way is provided.
 - 71.0312 The minimum building set-back distance from the road abutting the front of the property shall be forty (40) feet from the center of a forty-five (45) foot right-of-way. This will place the structure 17 1/2 feet behind the right-of-way line.
- 71.032 <u>Designation of Road Status</u>. All roads shown on the preliminary and final plats shall be clearly noted as to which roads are county standard and which are constructed to meet N.C. Department of Transportation requirements.
 - 71.0321 It is permissible to have both county standard and state approved roads within a subdivision. It is suggested that for a subdivision of substantial size with a main entrance road entering from an existing state road which will have a length of one thousand (1000) feet or more and may be extended in the foreseeable future, the entrance road should be constructed to meet N.C. Department of Transportation standards. This plan is suggested in order to insure mail delivery, state road maintenance and school bus service to a closer proximity of property owners located on county standard roads which may intersect the new public road.
 - 71.0322 Construction of a county standard road intersecting an existing state road with the intention of connecting and serving a new state approved road is prohibited.
- 71.033 <u>Disclosure</u>. The developer shall comply with N.C.G.S.136-102.6 which provides for a Disclosure Statement from the developer to the purchaser setting forth the status (whether public or private) of the road on which the property is located. The disclosure statement shall also fully disclose the party or parties upon whom responsibility for maintenance of such roads shall rest.

SECTION 72. Design Standards for Lots

The lot size, width, depth, shape and orientation, shall be appropriate for the location and terrain of the subdivision and for the type of development and use contemplated.

72.01 Lot Area. (SEE ALSO TABLE 1)

72.011 Lots served by public/community water and NPDES sewer shall have an area of at least eight thousand (8000) square feet.

- 72.012 Lots served by NPDES sewer but individual water shall have an area of at least ten thousand (10,000) square feet.
- 72.013 Lots served by individual sewer shall have an area of at least twenty-one thousand, seven hundred eighty (21,780) square feet (one-half acre). These requirements shall be increased on the recommendation of the Appalachian District Health Department based on site investigations or percolation rates and subsoil conditions.
- 72.014 Lots located within drinking water supply watersheds shall comply with the size requirements specified for WS-I, WS-II, WS-III, or WS-IV found in the Watauga County Watershed Protection Ordinances.
- 72.015 Individual lots within townhouse developments or townhome conversions must include an individual dwelling, together with front and rear yards or rights to yards in common areas, but are otherwise exempt from minimum lot area and setback requirements.

TABLE 1 - LOT AREA REQUIREMENTS

	PUBLIC/COMMUNITY WATER, NPDES & NON-DISCHARGE SEWER SYTEMS	PUBLIC/COMMUNITY WATER, INDIVIDUAL SEWER SYSTEMS	INDIVIDUAL WATER INDIVIDUAL SEWER SYSTEMS	INDIVIDUAL WATER NPDES SEWER SYSTEMS
Minimum Lot area in square feet	8,000	21,780	21,780	10,000
Minimum Lot width in feet	75-average 40-street line**	75-average 40-street line	75-average 40-street line	75-average 40-street line
Minimum lot depth in feet	125-average	125-average	125-average	125-average
Density in units per acres	5.4 (conventional) 6.155 (PUD***)	2 (conventional) 2.261 (PUD***)	2 (conventional) 2.261 (PUD***)	4.3 (conventional) 4.924 (PUD***)

^{**} Street line width for cul-de-sacs may be 30 feet.

- NOTES: (1) PUDs served by shared individual sewer systems (see definitions) shall be permitted density of 4.522 units per acre (this figure has 15% roadway deduction built it); density permitted where average cross slope exceeds 30% shall be 4 units per acre.
 - (2) Minimum lot size requirements may exceed those shown above if subdivision is located in areas of the County affected by the following state and local regulations:

Valle Crucis Historic District Ordinance (9-1-90)

Foscoe-Grandfather Zoning Ordinance (11-6-90)

Watershed Protection Zoning Ordinance (Winklers Creek, Howards Creek, Norris Branch,

Flat Top Branch, South, East and Middle Forks New River) (1-1-94)

High Quality Waters (HQW) regulations (Watauga River, Boone Fork Creek, Howards Creek) (8-1-90)

Outstanding Resource Waters (ORW) regulations (Elk Creek) (3-1-89)

(3) Setback: 15 feet from side and rear property lines; 40 feet from center of 45 foot right-of-way.

^{***} Multiply gross area by figures shown here. These figures have 15% deduction for roadways built in. These figures do not apply where the average cross slope is 30% or greater.

- (4) Appalachian District Health Department regulations require that 1 unit = 2 bedrooms for individual sewer systems.
- (5) Minimum lot areas are exclusive of road right-of-way.
- (6) Formula for units per acre: #units divided by total acres. Example: 10 units on 2 acres = 10/2= 5 units per acre.
- (7) Except as set forth in Section 72.06, A residential lot, meeting the minimum standards of this ordinance, or being a lot which was established prior to June 15, 1973, may accommodate a single residence, a duplex, or a single residence and a detached secondary residence such as a garage apartment, provided there are no more than two (2) units.
- 72.02 <u>Lot Width</u>. All lots shall have an average width of seventy-five (75) feet and a minimum width at the street line of forty (40) feet, thirty (30) feet on a cul-de-sac.
- 72.03 Lot Depth. All lots shall have an average depth of at least one hundred twenty-five (125) feet.
- 72.04 <u>Orientation of Lot Lines</u>. Side lot lines are encouraged to be designed substantially at right angles or radial to street lines depending upon terrain.
- 72.05 <u>Panhandle Lots</u>. The Planning Board or Staff may approve panhandle lots where it is impractical to serve an isolated lot by a state or county standard road. The frontage of the panhandle lot shall have a minimum width of thirty-five (35) feet which will provide an access strip between two standard lots to the isolated building site. The area of such strip shall be excluded in computing the lot area and the length of said strip shall not exceed three-hundred (300) feet. If the panhandle widens to seventy (70) feet or more, it shall be included in the acreage calculation.
- 72.06 Access to Lots. All lots within a subdivision shall have direct vehicular access to state or county standard roads, provided however that access to a maximum of three (3) lots (each lot containing no more than one residential unit) may be provided through use of a shared private driveway. A shared private driveway shall not exceed eighteen (18) percent grade, shall be contained within a 20 foot or greater right-of-way, and shall have a 35 foot minimum curve radii. Driveway travel area may be either stoned or paved and shall have a minimum width of ten (10) feet with a vertical clearance of not less than 13 feet 6 inches. The travel area must be designed to support the loads imposed by fire apparatus and provide all weather driving capabilities. Driveways that exceed 1,000 feet in length shall have an approved pullout area with a minimum width of 10 feet and minimum length of 40 feet to allow for two-way traffic. Shared driveways shall be constructed at the time of final plat submission. There shall be no obstructions within the right-of-way of shared driveways. The developer shall record with the Watauga County Register of Deeds an instrument setting forth provisions for maintenance of the shared driveway and shall maintain the driveway at least until such time that the maintenance is assumed by others. The provisions of this subsection are applicable to shared driveways serving more than one subdivision, or a subdivision and property outside of the subdivision. Decisions of the staff may be reviewed by the Planning Board upon written appeal submitted to the Director of Planning and Inspections within thirty (30) days of the staff decision.
- 72.07 <u>Building Setback Lines</u>. The minimum building setback distance shall be as stipulated in Table 2. Structures subject to setback requirements may be completed without regard to older, more stringent setback requirements found in older subdivisions. Building setbacks shall be measured from the property line to any part of the structure above ground, including eaves and overhangs, but not including walkways or driveway/parking areas. The owner or contractor shall certify compliance with setbacks prior to inspection of the building footings.

TABLE 2 - BUILDING SETBACK REQUIREMENTS

Type of Setback Amount of Setback

 Distance from center of right-of-way on Highways 321, 421, 221, 105, 194. (includes all frontages of multiple frontage lots) 80 feet, but shall in all cases be at least 15 feet from the street right-of-way line.

2. Distance from center of right-of-way on all other streets.

45 feet, or 40 feet per Section 71.0312.

(includes all frontages of multiple frontage lots)

3. Distance from cul-de-sac right-of-way. 15 feet

4. Distance from side property line. 15 feet

5. Distance from rear property line.

(if rear property line does not front on a road)

15 feet

6. Distance (horizontal) from a stream, river, or lake.

To be determined by Watauga County Flood Damage Prevention Ordinance or other applicable regulations including but not limited to High Quality Waters, Outstanding Resource Waters, and Watershed Protection

7. <u>Pre-existing Situations</u>. Setback requirements contained herein are not applicable to structures and lot lines which pre-existed this ordinance and/or pre-existed the subdivision of the land upon which the structures are located. The setbacks contained herein shall apply to any new or rebuilt structures located on the subject land.

SECTION 73. <u>Design Standards for Easements</u>.

Easements shall be provided as follows:

73.01 <u>Utility Easements</u>. Easements for underground or above ground utilities shall be provided where necessary across lots or preferably centered on rear or side lot lines and shall be at least ten (10) feet in width.

73.02 <u>Drainage Easements</u>. Where a subdivision is traversed by a stream or drainage way, a minimum easement of fifteen (15) feet shall be provided conforming to the lines of such stream.

ARTICLE VIII - PLANNED UNIT DEVELOPMENT

SECTION 80. Definition.

A "planned unit development" (PUD) is a tract of land under single, corporate, firm, partnership, or association ownership which is planned and developed as an integral unit. It is established in a single development operation or a definitely programmed series of development operations according to an approved master development plan and a preliminary site plan.

SECTION 81. Purpose.

It is the objective of this Article to encourage PUD proposals that exhibit such special qualities or concepts that they may deviate from standard ordinance requirements. These regulations are established in order

that each PUD proposal will be evaluated on its own merits. It is recognized that some proposals or concepts will be more successful than others and the approval of a specific proposal in one situation does not mean that a similar proposal would be acceptable in other circumstances. It is also recognized that only through ingenuity, imagination, and high quality design can residential or commercial developments be produced which are in keeping with the intent of this article but which are not constrained by the strict application of conventional use and dimensional requirements of the subdivision regulations.

A Voluntary Alternate Procedure

Use of the PUD procedure is not mandatory for the development of any site or area. Rather, this process will provide a voluntary alternate development procedure which has one or more of the advantages listed below.

- a) Permit creative approaches to the development of residential or commercial land, reflecting changes in the technology of land development.
- Accomplish a more desirable environment than would otherwise be possible, by providing for a variety of housing types, designs and arrangements.
- c) Provide for an efficient use of land which can result in smaller networks of utilities and streets and reduce development costs.
- d) Enhance the appearance of neighborhoods through the preservation of natural features, and the provision of recreational and open space areas.
- e) Provide an opportunity for new approaches to home ownership.
- f) Provide an environment of stable character compatible with surrounding residential and natural areas.

81.01 <u>Minimum Requirements.</u>

- a) The normal lot size, setbacks and frontage requirements are hereby waived for lots or building sites within the planned unit development, provided that the spirit and intent of this article are complied with in the total development plan, as determined by the Planning Board. Compliance with standard subdivision setback requirements the buffering and screening requirements found in Appendix J along the perimeter of a PUD is required. The Planning Board shall exercise ultimate discretion as to whether the total development plan does comply with the spirit and intent of this section.
- b) Height limitations: All buildings shall comply with the Watauga County Ordinance to Govern the Height of Structures or the NC Ridge Law, whichever is applicable.
- All streets providing access to a PUD and streets within a PUD shall be constructed to at least County standards regarding right-of-way and width, and must be paved.
- d) Every dwelling unit shall have access to a public or private street, walkway or other area dedicated to common use, and there shall be provision for adequate vehicular circulation to all development properties, in order to ensure acceptable levels of access for emergency vehicles.
- e) Every planned unit development shall provide at least two (2) off-street parking spaces per dwelling unit and commercial/office parking and loading space according to the following schedule.
 - 1. Parking space for commercial/office shall consist of one (1) off-street parking space for each two hundred (200) square feet of gross floor area for operations designed to attract and serve customers and clients on the premises; one (1) space for each four hundred (400) square feet

of gross floor area for operations designed to attract little or no customer or client traffic other than employees of the operation; one and one half (1.5) spaces per bedroom for hotels, motels, and inns; one and one half (1.5) spaces per three (3) employees for industrial and warehouse uses.

- 2. Parking spaces shall be a minimum of nine feet by eighteen feet (9' x 18') in size.
- 3. Loading/unloading space for commercial/ office uses shall consist of one (1) space at least three hundred (300) square feet in size for each five thousand (5000) square feet of gross floor area.
- 4. Parking and loading areas for all multi-unit buildings shall be accessible to fire department apparatus through the use of fire lanes or other means of access approved by the County Fire Marshal /Emergency Management Office.

g) Grading and erosion control shall be undertaken in accordance with Section 70.12.

81.02 <u>Land Development Standards</u>. Subject to the provisions set forth herein, residential, office, commercial, or mixed use PUD's are permitted uses. Common land must be an essential element of the PUD, provided in lieu of standard individual lots. A minimum of thirty- three percent (33%) of the total land area must be permanently dedicated permanent as any combination of common space, open space or green space. Road and parking areas and buildings are shall not be included in common land for purposes of this subsection; areas designated for septic drain fields and repair areas and well buffers shall be included. Also included, for example, are outdoor recreation areas and nowall structures such as picnic shelters.

81.021 <u>Residential Uses</u>. Residential units within a PUD may include single family detached or attached units, townhouse developments, garden apartments, patio homes, and other type residential units. Condominium, cooperative, individual, municipal, or any other type of ownership development may be recorded, and the plan shall be approved as a preliminary and final plat according to the requirements of the subdivision regulations.

81.022 <u>Non-Residential Uses</u>. Non-residential uses (commercial and office) within residential PUD's shall not constitute the primary use in the PUD, and non-residential uses shall be carefully designed to complement the residential uses within the PUD. Commercial/office PUD's are permitted, and are subject to the same requirements as residential PUD's including Subsection 81.021 above.

81.023 <u>Privacy</u>. Each development shall provide reasonable visual and acoustical privacy for all dwelling units. Fences, insulation, walkways, barriers, and landscaping shall be used, as appropriate, for the protection and aesthetic enhancement of property and the privacy of its occupants.

81.024 <u>Perimeter Requirements</u>. If topographical or other barriers within two hundred (200) feet of the development do not provide reasonable privacy for existing uses adjacent to the development, the Planning Board may require that structures located on the perimeter of the development be well screened in a manner which is approved by the Planning Board. If screening is required, the standards of Appendix J shall apply.

81.03 <u>Density</u>. The density which may be constructed within the Planned Unit Development shall be determined by dividing the gross project area minus fifteen percent (15%) of the total (to account for roadways) by the required lot area per unit which is required on Table 1 for conventional subdivisions, and modified by the increases in density permitted under this Section. Density (units per acre) may be increased (see Table 1) if the character of the development and/or amenities incorporated in the development warrant such increases provided that in no case shall the density

increase cause the density of the Planned Unit Development to be more than thirty-three percent (33%) in excess of the density which would be achieved under standard subdivision regulations.

- 81.031 <u>Limits Upon Density Increases</u>. If the Planning Board finds that any of the following conditions would be created by an increase in density, it may either deny an application for increase in density, or limit the increase in density by an amount sufficient to avoid the creation of any of the following conditions:
- a) Inconvenient or unsafe access to the development.
- b) Traffic congestion in streets adjoining the development.
- c) An excessive burden imposed on parks, recreational areas, schools, and other public facilities which serve or are proposed to serve the development.
- 81.032 <u>Denial of Density Increases</u>. The increases in density shall not apply where the average cross slope is thirty (30) percent or greater. See appendix H for method of determining average cross slope.
- 81.04 <u>Conveyance and Maintenance of Common Land</u>. Conveyance and maintenance of common land, common elements, open space, green space, recreational areas and other facilities owned in common shall be in accordance with the Unit Ownership Act (Chapter 47-A of the North Carolina General Statutes), the Condominium Act (Chapter 47-C), the Planned Community Act (Chapter 47-F) and/or any other applicable state or federal law.

81.05 Improvements

- 81.051 <u>Circulation Facilities</u>. The arrangement of public and common ways for pedestrian and vehicular circulation in relation to other existing or planned streets in the area, together with provisions for street improvements, shall be in compliance with standards set forth in Subsections 71.023 and 71.024 above (unless a variance for one lane traffic has been granted). Upon application by the developer and good cause shown, the Planning Board may permit changes or alterations of such standards which are consistent with the spirit and intent of this section.
- 81.052 Utilities. Whenever reasonably possible, all Planned Unit Developments shall provide for underground installation of utilities (including electricity and telephone) in both public ways and private extensions thereof. Provisions shall be made for acceptable design and construction of storm water facilities including grading, gutters, piping, treatment of turf to handle storm waters and erosion prevention. Utilities and maintenance of facilities shall be in accordance with the requirements and regulations of the appropriate governmental authority having jurisdiction thereof.

A planned unit development application shall not be approved unless adequate assurance is given that public or community water and sanitary sewer service will be available, except that upon application by the developer and good cause shown, the Planning Board may modify or waive this requirement provided such action is consistent with the spirit and intent of this section.

81.053 <u>Pedestrian Circulation</u>. Any pedestrian circulation system and its related walkways shall be insulated as completely and as reasonably as possible from the vehicular street system in order to provide separation of pedestrian and vehicular movement. This shall include where deemed to be necessary by the Planning Board pedestrian underpass or overpass in the vicinity of schools, playgrounds, local shopping areas, and other neighborhood uses which generate a considerable amount of pedestrian traffic.

81.06 <u>PUD Reviewed As Subdivision</u>

It is the intent of this regulation that subdivision review under these regulations be carried out as an integral part of the review of a Planned Unit Development under the Section. The plans required under this Section must be submitted in a form which substantially will satisfy requirements of these regulations for the preliminary and final plat approvals. The plans may also be subject to review by the County Board of Adjustment if the PUD is proposed in a zoned area. Approval of a Conditional Use Permit for a PUD by the Board of Adjustment shall constitute preliminary plat approval; Planning Board approval of preliminary plat(s) is not required. The Planning Board shall approve all final plats. The Planning Staff has the authority to approve final plats consisting of up to ten (10)lots or buildings. The Planning Board shall approve all other final plats.

81.061 <u>Phased Developments</u>. If the proposed PUD is to be developed in phases, the developer shall submit a master plan as specified in Section 64 of this Ordinance.

81.062 <u>Advisory Opinion</u>. Prior to formal master plan or a preliminary plat submission, the developer is encouraged to submit a sketch plan of the PUD to the Planning Staff in order to obtain an advisory opinion of the project's feasibility.

SECTION 82. Affordable Housing PUD.

It is the objective of this section to encourage the provision of housing that is affordable to low and moderate income households. These regulations are established in support of Watauga County's adopted Affordable Workforce Housing policy (See Appendix "L") and provide a voluntary alternative procedure to encourage development of housing affordable to all income levels, particularly first time home buyers.

The following are definitions of the words or terms utilized in this Section:

Affordable Dwelling Unit. A dwelling unit that is offered for sale or rent at a total monthly mortgage or rental price (including utilities) which is no greater than 1/12 of 30% of the Area Median Income as established annually by the United Stated Department of Housing and Urban Development, adjusted for assumed household size based on unit size. The assumed household size shall be (2) persons in a one bedroom unit, (3) persons in a two bedroom unit, and (4) persons in units containing three or more bedrooms.

Affordable Housing PUD. A Planned Unit Development, as defined by Section 80., in which 51% or more of the included dwelling units meet the definition of an Affordable Dwelling Unit.

82.01 <u>Minimum Requirements.</u>

The minimum requirements for development of an Affordable Housing PUD shall be as established in Section 81.01, with the exception of the following:

- a.) Streets within an Affordable Housing PUD shall be constructed in accordance with Section 71.023. The right-of- way shall not be less than thirty (30) feet.
- b.) Affordable Dwelling Units within an Affordable Housing PUD shall provide one (1) off-street parking space per unit.
- c.) When an Affordable Housing PUD contains both Affordable Dwelling Units and market rate housing, the Affordable Dwelling Units shall be intermixed with the market rate units.
- d.) When an Affordable Housing PUD contains both Affordable Dwelling Units and market rate housing, the general exterior design and appearance of the Affordable Dwelling Units shall be compatible with the market rate units.

82.02 <u>Land Development Standards.</u>

The land development standards for an Affordable Housing PUD shall be as established in Section 81.02.

82.03 Density.

The density which may be constructed within an Affordable Housing PUD shall be determined by the capacity of the proposed water and sewer systems, provided that the proposed density does not result in the any of the following conditions:

- a.) Inconvenient or unsafe access to the development.
- b.) Traffic congestion in the streets adjoining the development.
- c.) An excessive burden imposed on parks, recreation areas, schools and other public facilities which serve or are proposed to serve the development.

82.04 <u>Conveyance and Maintenance of Common Land</u>.

Conveyance and maintenance of common land within an Affordable Housing PUD shall be as established in Section 81.04.

82.05 Improvements.

Required improvements within an Affordable Housing PUD shall be as established in Section 81.05.

82.06 Procedure.

Applications for an Affordable Housing PUD shall be reviewed by Planning Board or Board of Adjustment in accordance with Section 81.06. In addition:

- a.) Applications containing Affordable Dwelling Units shall be processed with priority over others.
- b.) Highest priority for processing shall be given to applications involving partnerships with a community land trust or other non-profit organization responsible for ensuring long-term retention of affordable housing.
- c.) The County shall waive review fees associated with Affordable Housing PUDs meeting the criteria established herein.
- d.) If market rate housing units are included within an Affordable Housing PUD constructed in phases or over a time period exceeding 12 months, a proportional amount of Affordable Dwelling Units must be completed concurrently with the market rate housing units.
- e.) An agreement in a form approved by the County must be recorded with the Register of Deeds requiring Affordable Dwelling Units which are provided under this section to remain as affordable housing for the life of the project. This agreement shall be a covenant running with the land, binding on the assigns, heirs and successors of the applicant.

ARTICLE IX - INSTALLATION OF PERMANENT REFERENCE POINTS AND IMPROVEMENTS

SECTION 90. PERMANENT REFERENCE POINTS.

Prior to the approval of the final plat, permanent reference points shall have been placed in accordance with N.C.G.S. 89C and N.C.G.S. 47-30, which provide regulations for surveyors for the mapping of subdivisions. Additionally, the following requirements shall be met:

- 90.01 <u>Block Tie Lines</u>. Each block shall have adequate tie line(s) showing bearing and distance between one established point on each side of the road.
- 90.02 <u>Certificate</u>. A certificate signed by the surveyor meeting the requirements of N.C.G.S. 47-30 et. seq. for proof upon oath that the plat is in all respects correct, written as shown in Subsection 65.032.

SECTION 91. Installation of Improvements.

Prior to the approval of the final plat, the subdivider shall have complied with the following requirements.

- 91.01 <u>Streets and Storm Drainage Facilities</u>. All streets and storm drainage facilities in the subdivision shall be constructed in accordance with specifications and standards of the State Department of Transportation, Division of Highways, or the Watauga County Road Standards.
- 91.02 <u>Water Lines</u>. Where public water is reasonably accessible, the subdivider shall connect with the public supply and shall provide water mains and a suitable water connection to each lot. Where a public water supply is not reasonably accessible, the subdivider may provide for connection to a community system, establishment of a new public or community system, or for shared or individual wells. Water source shall be noted on the final plat.
- 91.03 Sanitary Sewers. Where a public sanitary sewer system is reasonably accessible, the subdivider shall connect with the public system and shall provide a connection for each lot. Where a public sanitary sewer system is not accessible, the subdivider may provide for connection to an existing private system, establishment of a new private system, or for shared or individual septic systems. Sewage disposal method shall be noted on the final plat.
- 91.04 <u>Installation at time of Final Plat</u>. In the event that any public or community utilities are not installed at the time of final plat approval, bond or other security guarantee may be required by the Planning Board as specified in Section 92.

SECTION 92. Deferment of Improvements.

Where it is in the best interest of all parties concerned to defer the installation or completion of some required improvement, the Planning Board may approve the final plat if the subdivider posts a bond with surety or other guarantees satisfactory to the County Commissioners in an amount equal to the estimated cost of the deferred improvements plus twenty (20) percent. Such guarantees shall assure either the performance of the specified work or payment of the specified sum to the County if such improvements have not been installed within the time specified on the final plat. At least fifty percent (50%) of the required improvements shall be completed prior to submission of a request for approval of a performance guarantee by a subdivider.

ARTICLE X - REGULATION OF MULTI-UNIT STRUCTURES

SECTION 100. Definition.

A "multi-unit" structure is a building containing three (3) or more separate and independent dwellings, offices, or commercial establishments (excluding hotels/motels). This definition shall apply whether the building and/or individual units contained within are for sale, lease, or rent.

An "Affordable Housing Multi-Unit Structure" is a multi-unit structure containing at least (3) dwelling units, 51% or more of which are offered for sale or rent at a total monthly mortgage or rental price (including utilities) which is no greater than 1/12 of 30% of the Area Median Income as established annually by the United Stated Department of Housing and Urban Development, adjusted for assumed household size based on unit size. The assumed household size shall be (2) persons in a one bedroom unit, (3) persons in a two bedroom unit, and (4) persons in units containing three or more bedrooms.

SECTION 101. Purpose.

The purpose of this article is to provide for a site plan review of multi-unit structures in order to regulate density, parking/loading, building setbacks, and other public health, safety, and general welfare concerns.

SECTION 102. Application of Article.

This Article shall apply to any multi-unit construction which consists of one (1) building only. Any multi-unit development consisting of two (2) or more building sites or any townhouse development regardless of the number of buildings, shall comply with Article VIII (Planned Unit Development) of this Ordinance, including phased developments where each phase consists of one (1) building only.

SECTION 103. Standards of Design.

The developer shall observe the following standards of design.

103.01 Density.

The number of units per acre allowed shall depend upon the availability of public/community water and sewer facilities, and shall be determined as described in Subsection 81.03 and depicted on Table 1. If no roadway is to be constructed, the same method of calculating density shall be used, except that the gross area will not be required to be reduced by fifteen (15) percent. A minimum of thirty- three percent (33%) of the total land area must be permanently dedicated permanent as any combination of common space, open space or green space. Road and parking areas and buildings are shall not be included in common land for purposes of this subsection; areas designated for septic drain fields and repair areas and well buffers shall be included. Also included, for example, are outdoor recreation areas and nowall structures such as picnic shelters.

For Affordable Housing Multi-Unit Structures, the number of units per acre allowed shall depend upon the capacity of proposed water and sewer system(s), provided that the proposed density does not result in the any of the following conditions:

- a.) Inconvenient or unsafe access to the development.
- b.) Traffic congestion in the streets adjoining the development.
- c.) An excessive burden imposed on parks, recreation areas, schools and other public facilities which serve or are proposed to serve the development.

103.02 Off-Street Parking/Loading.

The provisions of Subsection 81.01 (e) shall apply. At a minimum, parking areas shall be graveled.

For Affordable Multi-Unit Structures, one (1) required off-street parking space may be eliminated for each Affordable Dwelling Unit provided. Additional parking reductions may be allowed when development:

- a.) Is an adaptive re-use of previously developed property, or
- b.) Is located within 1 mile of Appalachian State University or other major employment center, or
- c.) Is located on an established AppalCart Route, or
- d.) Has transit service or other acceptable alternative transportation provided by the developer.

103.03 Streets and Private Drives.

All multi-unit structures shall front on a state maintained road or a county standard road as defined in this Ordinance. A private drive may be used to provide access to one three (3) unit structure.

103.04 <u>Height Requirements</u>.

All multi-unit structures shall comply with the Ordinance Governing the Height of Structures in Watauga County or the North Carolina Ridge Law, whichever is applicable. Building Height will be determined by the Watauga County Building Inspector.

103.05 Building Setback Requirements.

Building setbacks shall conform with Table 2 (Subsection 72.017), unless superseded by Appendix J.

103.06 Utilities.

Developers of multi-unit structures are encouraged to provide public/community water and sewer facilities whenever feasible. Developers are also encouraged to provide underground electric and telephone lines where feasible.

103.07 Buffers.

It is the intent of this ordinance to promote high quality multi-unit developments which do not create a nuisance, aesthetic or otherwise, for existing adjacent residential areas. Therefore, the Planning Board or Staff may require planted buffer(s) in order to prevent such nuisance. If a buffer is required, the provisions of Appendix J shall apply. A Staff decision to require a buffer is subject to review by the Planning Board upon written appeal submitted to the Director of Planning and Inspections within thirty (30) days of the staff decision.

SECTION 104. Submission of Site Plans.

Developers of proposed multi-unit structures which will be regulated by this Article shall submit a site plan to the Planning Staff. If the proposed structure contains ten (10) or less units, the Staff shall approve or disapprove said plan. If the proposed structure contains eleven (11) or more units, or the developer is requesting a variance, the Planning Board shall approve or disapprove said plan. Construction may begin upon such approval. Site plans shall show how the requirements of Section 103 will be met. Specifically, site plans shall include as applicable:

104.01 A sketch vicinity map showing the relationship of the proposed development with the surrounding area.

- The location of existing and platted property lines, streets, buildings, water courses, transmission lines, sewers, bridges, culverts, and drain pipes, water mains, city and county line (if adjoining) and any public utility easements.
- 104.03 Boundaries of the tract shown with distances and approximate acreage.
- 104.04 Names of adjoining property owners or subdivisions.
- 104.05 Zoning classification, if any, both on the land to be developed and on adjoining land.
- 104.06 Proposed streets, street names, rights-of-way, roadway widths, approximate grades and proposed drainage facilities.
- 104.07 Other proposed rights-of-way or easements showing locations, widths and purposes.
- 104.08 Proposed building set back lines.
- 104.09 Proposed utility layouts (sewer, water, electricity showing connections to existing systems or plans for central water system or package sewage system, or designation for individual water and sewage.
- 104.10 Proposed parks, open spaces, or any other public areas.
- 104.11 Name of owner, developer, engineer and registered surveyor.
- 104.12 Title, date, north point and graphic scale.
- 104.13 When an area covered by the plan includes or abuts a water area (stream, river or lake) the following additional information is required:
 - 104.131 Relationship with floodway and flood plain as delineated by the county floodway boundary and flood insurance rate maps.
 - 104.132 Any proposed dock lines beyond which no dock structure may be constructed.
 - 104.133 Methods of providing ingress and egress from uplands to water area.
 - 104.134 Names of the owners of the water area.
- 104.14 A soil erosion control plan shall be submitted along with the site plan if required by ordinance or statute. Grading and erosion control shall be undertaken in accordance with Section 70.12.

SECTION 105. Inspections.

Prior to issuance of an Inspection Certificate for a final building inspection, the Planning Staff shall conduct a site inspection to assure that the multi-unit structure meets the requirements of this Article. The developer of a multi-unit structure shall pay an inspection fee (in addition to purchase of a building permit) in the same amount per structure as is assessed for Planned Unit Developments.

ARTICLE XI - VARIANCES

Where, because of topographical or other conditions peculiar to the site, or as otherwise specified in this ordinance (Sections 70.05, 70.012, 71.025, 71.028), strict adherence to the provisions of this ordinance

would cause an unnecessary hardship, the Planning Board may authorize a variance, if such variance can be made without destroying the intent of this ordinance. The Planning Board shall make written findings which either supports the granting of the variance or which specify why the variance should not be granted. All requests for variances must be made in writing by the developer or by the affected property owner. All requests for variance from setbacks shall be accompanied by a surveyed drawing showing property lines, right-of-way lines, existing structures, and proposed structures.

A variance may also be proper when environmental concerns are viewed in light of the spirit and intent of the planning ordinances. Such request may be made by the applicant or any member of the planning board. Variances will not ordinarily be granted if the special circumstances on which the applicant relies are a result of the actions of the applicant or owner or previous owners.

Reasonable conditions may be imposed in connection with a variance as deemed necessary to protect the best interests of the surrounding property or neighborhood, and otherwise secure the purpose and requirement of this chapter.

When unnecessary hardships would result from strict application of the ordinance, upon application by an aggrieved party with standing, the Planning Board may hold a hearing pursuant to NCGS §160A-388 (a2) and may grant variances to the provisions of the ordinance in accordance with the standards and procedures established in NCGS §160A-388(d), and as established by County policy.

ARTICLE XII - PENALTIES

SECTION 120. Building Permits

No permits for any building or structures will be issued upon any land requiring approval as a subdivision under the conditions set forth herein, unless a final plat is recorded, except as set forth elsewhere in this ordinance.

SECTION 121. Misdemeanor.

It shall be a violation of N.C.G.S.153A-334, if a person who is the owner or the agent of the owner of land located within the territorial jurisdiction of this subdivision ordinance, subdivides his land in violation of the ordinance or transfers or sells land by reference to, exhibition of, or any other use of a plat showing such subdivision before the plat has been properly approved under this ordinance and recorded in the Office of the Register of Deeds. Such violation shall be a Class 1 misdemeanor.

- 121.01 The description by metes and bounds in the instrument of transfer or other document used in the process of selling or transferring land does not exempt the transaction from this penalty.
- The provisions of this section shall not prohibit any owner or its agent from entering into contracts to sell or lease by reference to an approved preliminary plat for which a final plat has not yet been properly approved under this ordinance or recorded with the Register of Deeds, provided the contract complies with the provisions of NCGS 153A-334(b) or (c).

SECTION 122. Injunctive Relief and Other Equitable Remedies.

The County may bring an action for injunction and order abatement for any illegal subdivision, or transfer, conveyance or sale of land therein and the Court shall, upon appropriate findings, issue an injunction and order requiring the offending party to comply with this subdivision ordinance, under N.C.G.S.153A-123(e).

This ordinance may also be enforced by other appropriate equitable remedies issued from a court of competent jurisdiction under N.C.G.S.153A-123(d).

SECTION 123. Civil Penalties.

In lieu of or in addition to the criminal penalties set forth above, a subdivider or other person violating this ordinance may be subject to a civil penalty pursuant to N.C.G.S.153A-123 of not more than \$500.00. Each day the individual is in violation of this ordinance shall be considered a separate offense. Prior to assessing a civil penalty, the County shall give notice to the offending party and a period of not less than ten (10) days to cure the violation. Once notice of the initial violation is given to the offending party, it shall not be necessary for subsequent notice to be given for subsequent days in which the offending party is in violation of this ordinance. If the offending party does not pay such penalty within thirty (30) days of notification of the assessment, it may be recovered by the County in a civil action in the nature of a debt. The offending party may contest said penalty in the court of appropriate jurisdiction.

SECTION 124. Appellate Procedure. Appeals.

Any action taken by the Watauga County Planning Board pursuant to this ordinance adverse to any party with standing to contest said decision, may be taken to the Watauga County Board of Commissioners within thirty (30) days of the date of the decision by submitting written notice of appeal to the Watauga County Manager's Office. The notice of appeal shall state the grounds for the appeal with specificity. The County Manager shall schedule a hearing for the next regular Board of County Commissioners meeting (provided the appeal is received prior to the meeting agenda deadline) and notify the appellant of this meeting. The Board of County Commissioners shall conduct a de novo review and render a decision affirming, reversing, remanding or modifying the decision of the Planning Board.

Any action taken by the Ordinance Administrator pursuant to this ordinance adverse to any party with standing to contest said decision, may be taken by giving notice of appeal in writing to the Ordinance Administrator and the Clerk to the Board of Commissioners within thirty (30) days following issuance of the final order. The Board of Adjustment shall hear an appeal within a reasonable time and may affirm, modify and affirm, or reverse the order.

A decision of the Watauga County Planning Board or the Board of Commissioners on the appellants appeal may be appealed to the Watauga County Superior Court by the appellant. Such appeal shall be in the nature of a petition for certiorari and must be filed within thirty (30) days of the date of the decision of either Board.

Nothing in this section shall be deemed to amend or replace any appeals procedure set forth more specifically under any specific provision of this ordinance.

Any action taken by the Watauga County Planning Board pursuant to this ordinance adverse to any party with standing to contest said decision may be taken to the Superior Court of Watauga County, pursuant to NC General Statute 153A-336, within thirty (30) days of the decision.

ARTICLE XIII - AMENDMENTS

SECTION 130. Amendment Procedure.

This ordinance may be amended from time to time by the Board of County Commissioners as herein specified, but no amendment shall become effective unless it shall have been proposed by or shall have been submitted to the Planning Board for review and recommendation. The Planning Board shall have thirty (30) days within which to submit its report. If the Planning Board fails to submit a report within the specified time, it shall be deemed to have recommended approval of the amendment.

Should any Federal or State regulation or statute incorporated herein by reference or otherwise referred to herein, be changed or amended, or should either require or mandate a different procedure or change or impose new, different or additional requirements, then, in that event, this ordinance shall be deemed to have been amended without further action to have complied with such new, additional or amended requirements.

APPENDIX A

GUIDE FOR SUB-DIVISION DEVELOPMENT IN WATAUGA COUNTY

- 1. Evaluate your property for either sub-dividing or planned unit development (resorts, clusters, timeshares, condominiums, townhouses, apartments, etc.) suitability.
- Evaluate your capital outlay for road(s) and other improvement and environmental protection measures.
- 3. Consult the Department of Planning and Inspections at (828)265-8043 to ascertain the legal aspects and requirements for any such projects.
- 4. Consult a licensed surveyor and/or professional engineer for project drawings and layout.
- 5. Maintain close contact with those persons contracted for the planning phase of the project so as to have a working knowledge of the project.
- 6. Solicit bids and/or contract a grading contractor to complete all planned construction.
- 7. The developer will be responsible for environmental protection measures during development and also will be financially responsible for all work on the project.
- 8. Present a finished development that complies with all local and state ordinances concerning land use and also one that is appealing to the consumer.
- 9. In working with the Watauga County Ordinance to Govern Subdivisions and Multi-Unit Structures, the Watauga County Soil Erosion and Sedimentation Control Ordinance and the Watauga County Building Inspectors and Fire Marshal, those persons responsible for each area will assist you in the construction stages of development.
- 10. Obtain copies of the following additional Ordinances from the Department of Planning and Inspections as needed:

Flood Damage Prevention Ordinance.

N.C. Ridge Law.

Ordinance to Govern the Height of Structures.

Mobile Home Parks Ordinance.

Subdivision Regulations for Recreational Vehicle Parks.

Valle Crucis Historic District Ordinance.

Foscoe Grandfather Zoning Ordinance.

Watershed Protection Zoning Ordinance.

Watershed Protection Ordinance for Pond Creek.

APPENDIX B

GUIDELINES FOR DEVELOPING EROSION AND SEDIMENT CONTROL PLANS FOR WATAUGA COUNTY, NORTH CAROLINA

I. INTRODUCTION

Extensive amounts of sediment are produced from grading streets and roads in the mountain sections of North Carolina when erosion control measures are not properly designed and installed. Irreversible damage to land, streams and lakes is occurring from acceleration of development in this area. This is offered as a minimal guideline, but the developer must keep in mind that the Sediment and Pollution Control Act and the Watauga County Soil Erosion and Sedimentation Control Ordinance are performance oriented and s/he must do whatever is necessary to prevent off-site damage.

This guide is developed to assist planners and developers to protect land and streams from sedimentation as required by the Watauga County Soil Erosion and Sedimentation Control Ordinance.

The Ordinance requires that an erosion control plan be prepared and its measures installed where one-half acre or more is disturbed by grading. This also applies to all subdivision roads and any land disturbing activity which causes off-site erosion damage regardless of acreage.

The practices in this guide, when properly installed and maintained, are methods used in the past that have minimized erosion and sedimentation and meet the mandatory standards required by the Sedimentation Pollution Control Act of 1973 and the Watauga County Soil Erosion and Sedimentation Control Ordinance. The mandatory standards are listed on the following page.

II. MANDATORY STANDARDS FOR LAND DISTURBING ACTIVITY

No land disturbing activity subject to this article shall be undertaken except in accordance with the following mandatory requirements:

a. Buffer Zone

- (1) No land-disturbing activity during periods of construction or improvement to land shall be permitted in proximity to a lake or natural watercourse unless a buffer zone is provided along the margin of the watercourse of sufficient width to confine visible siltation within the twenty-five percent (25%) of the buffer zone nearest the land-disturbing activity. Waters that have been classified as trout waters by the Environmental Management Commission shall have an undisturbed buffer zone 25 feet wide or of sufficient width to confine visible siltation within the twenty-five (25%) of the buffer zone nearest the land-disturbing activity, whichever is greater. Provided, however, that the county may approve plans which include land-disturbing activity along trout waters when the duration of said disturbance would be temporary and the extent of said disturbance would be minimal. This subdivision shall not apply to a land-disturbing activity in connection with the construction of facilities to be located on, over, or under a lake or natural watercourse.
- (2) Unless otherwise provided, the width of a buffer zone is measured from the edge of the water to the nearest edge of the disturbed area, with the 25 percent of the strip nearer the land-disturbing activity containing natural or artificial means of confining visible siltation.
- (3) The 25 foot minimum width for an undisturbed buffer zone adjacent to designated trout waters shall be measured horizontally from the top of the bank.
- (4) Where a temporary and minimal disturbance is permitted as an exception by Section 7(a)(1) of this ordinance, land-disturbing activities in the buffer zone adjacent to designated trout waters shall be

limited to a maximum of 10% of the total length of the buffer zone within the tract to be distributed such that there is not more than 100 linear feet of disturbance in each 1000 linear feet of buffer zone. Larger areas may be disturbed with the written approval of the Director.

- (5) No land-disturbing activity shall be undertaken with a buffer zone adjacent to designated trout waters that will cause adverse temperature fluctuations, as set forth in 15A NCAC 2B.0211 "Fresh Surface Water Classification and Standards", in these waters.
- a. Graded Slopes and Fills The angle for graded slopes and fills shall be no greater than the angle which can be retained by vegetative cover or other adequate erosion control devices or structures. In any event, The grading plan and specifications controlling execution of land-disturbing activities shall adhere to the following standards:
 - A. Maximum cut slopes shall be 2H: 1V.
 - B. Maximum fill slopes shall be 2H: 1V.

Innovative designs exceeding the slope standards specified herein may be approved when accompanied by a site-specific subsurface investigation, report and recommendation performed by a registered professional engineer competent in geotechnical engineering. In any event, aAll grades shall be sloped to drain surface water away from buildings, pavements, slopes and structures, as applicable.

Slopes left exposed will, within 15 working days or 30 calendar days of completion of any phase of grading, whichever period is shorter, be planted or otherwise provided with ground cover, devices, or structures sufficient to restrain erosion.

- b. Ground Cover Whenever land-disturbing activity is undertaken on a tract comprising more than one-half acre, if more than one-half acre is uncovered, the person conducting the land-disturbing activity shall install such sedimentation and erosion control devices and practices as are sufficient to retain the sediment generated by the land-disturbing activity within the boundaries of the tract during construction upon and development of said tract, and shall plant or otherwise provide a permanent ground cover sufficient to restrain erosion after completion of construction or development. Except as provided in Section III (b)(5) of this ordinance, provisions for a ground cover sufficient to restrain erosion must be accomplished within 15 working days or 90 calendar days following completion of construction or development whichever period is shorter.
- c. <u>Prior Plan Approval</u> No person shall initiate any land-disturbing activity on a tract if more than one-half acre is to be uncovered unless, thirty or more days prior to initiating the activity, an erosion and sedimentation control plan for such activity is filed with and approved by Watauga County, or unless for land-disturbing activity or more than a half acre but less than an acre the requirement for such plan had been waived as specified in Section 17. The County will attempt to review plans as quickly as possible. The initiation of land-disturbing activities shall not be restricted when the plan is approved and permit issued in less than 30 days.

III. DESIGN AND PERFORMANCE STANDARD

- a. Except as provided in Section 8(b)(2) of this ordinance erosion and sedimentation control measures, structures, and devices shall be so planned, designed, and constructed as to provide protection from the calculated maximum peak rate of runoff from the 10-year storm. Runoff rates shall be calculated using the procedures in the USDA, Soil Conservation Service's "National Engineering Field Manual for Conservation Practices", or other acceptable calculation procedures.
- In High Quality Water (HQW) zones the following design standards shall apply:

- (1) Uncovered areas in HQW zones shall be limited at any time to a maximum total area within the boundaries of the tract of 20 acres. Only the portion of the land-disturbing activity within a HQW zone shall be governed by this section. Larger areas may be uncovered within the boundaries of the tract with the written approval of the Director.
- (2) Erosion and sedimentation control measures, structures, and devices within HQW zones shall be so planned, designed and constructed to provide protection from the run off of the 25-year storm which produces the maximum peak rate of run off as calculated according to procedures in the United States Department of Agriculture Soil Conservation Service's "National Engineering Field Manual for Conservation Practices" or according to procedures adopted by any other agency of this state or the United States or any generally recognized organization or association.
- (3) Sediment basins within HQW zones shall be designed and constructed such that the basin will have a settling efficiency of at least 70% for the 40 micron (0.04 mm) size soil particle transported into the basin by the runoff of that 2-year storm which produces the maximum peak rate of runoff as calculated according to procedures in the United States Department of Agriculture Soil Conservation Service's "National Engineering Field Manual for Conservation Practices" or according to procedures adopted by any other agency of this state or the United States or any generally recognized organization or association.
- (4) Newly constructed open channels in HQW zones shall be designed and constructed with side slopes no steeper than 2 horizontal to 1 vertical if a vegetative cover is used for stabilization unless soil conditions permit a steeper slope or where the slopes are stabilized by using mechanical devices, structural devices or other acceptable ditch liners. In any event, the angle for side slopes shall be sufficient to restrain accelerated erosion.
- (5) Ground cover sufficient to restrain erosion must be provided for any portion of a land-disturbing activity in a HQW zone within 15 working days or 60 calendar days following completion of construction or development, whichever period is shorter.

IV. PLANNING AND DESIGN CONSIDERATIONS TO CONTROL EROSION AND SEDIMENTATION

The following list of considerations, activities, and techniques of development within Watauga County should all be taken into account during the planning phase of a development:

- 1. Reducing the Potential for Off-site Sediment Damage
- 2. Location of Roads
- 3. Soil Types and Properties
- Buffer Zones
- 5. Construction Techniques
- 6. Sequence of Construction and Time of Soil Exposure
- 7. Seasonal Construction Scheduling
- 8. Clearing and Grubbing
- 9. Stream Crossings and Stream Protection
- 10. Road Grades and Side Ditches
- 11. Road Cut & Fill Slopes
- 12. Underground Seepage or Wetlands
- 13. Culvert Placement and Sizing
- 14. Borrow and Waste Areas
- 15. Utility Placement
- 16. Roadbed Stabilization
- 17. Floodplain/Floodway
- 18. Specifications Guide for Application of Temporary Seeding
- 19. Permanent Vegetation
- 20. Specifications Guide for Permanent Planting of Vegetation on Road and Right-of-Way

When planning for the considerations listed above, minimum acceptable standards must be adhered to. These standards have been established to control erosion and sedimentation during construction, and also to control erosion during the life-time operation of roads built in Watauga County.

APPENDIX C

EROSION AND SEDIMENTATION CONTROL PLAN CHECKLIST

The following items shall be incorporated with respect to specific site conditions, in an erosion and sedimentation control plan

LOCATION INFORMATION	Design calculations cross sections and method of stabilization of
	existing and planned channels (include temporary linings)
Project location	Design calculations and construction details of energy
Roads, street	dissipators below culvert and storm sewer outlets (for rip-rap
North arrow Scale	aprons, include stone sizes (diameters and apron dimensions)
Adjoining lakes, streams or other	Soil information below culvert storm outlets
major drainage ways	Design calculations and construction details to control ground-
major dramage ways	water, i.e., seeps, high water table, etc.
GENERAL SITE FEATURES	Names of receiving watercourse or name of municipal operator (only where stormwater discharges are to occur)
No. 41. a.v.a.v.	
North arrow	EDOCIONI CONTROL MEACUREC
Scale-	EROSION CONTROL MEASURES
Property line	Legend
Legend	Location of temporary and permanent measures
Existing contours	Construction drawings and details for temporary and
Proposed contours	permanent measures
Limit and acreage of disturbed area	Design calculations for sediment basin and other measures
Planned and existing building locations	Maintenance requirements during construction
and elevations	Person responsible for maintenance during construction
Planned and existing road locations	Maintenance requirements and responsible person(s) of
and elevations	permanent measures
Lot and/or building numbers	
Land use of surrounding areas	VEGETATIVE STABILIZATION
Rock outcrops	<u></u>
Seeps or springs	Areas and acreage to be vegetatively stabilized
Wetland limits	Planned vegetation with details of plants, seed, mulch and
Easements	fertilizer
Streams, lakes, ponds, drainage ways, dams	Specifications for permanent and temporary vegetation
Boundaries of the total tract	Method of soil preparation
If the same person conducts the land-disturbing	
activity and any related borrow or waste activity,	
the related borrow or waste activity shall	NOTE: Should include provision for ground cover on exposed slopes within
constitute part of the land-disturbing activity unless	15 working days following completion of any phase of grading,
the borrow or waste activity is regulated under the	permanent ground cover for all disturbed areas within 30 working
Mining Act of 1971, or is a landfill regulated by the	days or 90 calendar days (which- ever is shorter) following
Division of Solid Waste Management. If the land-	completion of construction or development.
disturbing activity and any related borrow or waste	
activity are not conducted by the same person, they	
shall be considered separate land-disturbing activities	
Stockpiled topsoil or subsoil location	OTHER REQUIREMENTS
Street profiles	
	Narrative describing construction sequence (as needed)
SITE DRAINAGE FEATURES	Narrative describing the nature and purpose of the construction
Existing and planned drainage patterns (include off-	activity
site areas that drain through project)	Completed Financial Responsibility/Ownership Form (to be
Size of Areas to be disturbed (Acreage)	signed by person financially responsible for project
Size and location of culverts and sewers	Bid specifications regarding erosion control
Soils information (type, special characteristics)	Construction sequence related to sedimentation and erosion
Design calculations for peak discharges of runoff	control (include installation of critical measures prior to initiation
(including the construction phase and final runoff	of the land-disturbing activity and removal of measures after areas
coefficients of the site)	they serve have been permanently stabilized)
Design calculations and construction details for	and, serve mave occur permanentry statistized)
culverts and storm sewers	

APPENDIX D FINANCIAL RESPONSIBILITY /OWNERSHIP FORM SEDIMENTATION POLLUTION CONTROL ACT

No person may initiate a land-disturbing activity on one or more acres as covered by the Act before this form and an acceptable erosion and sedimentation control plan have been completed and approved by the Land Quality Section, NC Department of Environment, and Natural Resources. (Please type or print and, if question is not applicable, place N/A in the blank).

Part A.								
1.	Project Na	ame						
2.	Location of	Location of land-disturbing activity: County						
	City or To	ownship	, ar	nd Highway/Stree	t			
3.	Approxim	ate date land-distu	rbing activity will b	e commenced:				
4.	Purpose of development (residential, commercial, industrial, etc.):							
5.	Total acre	age disturbed or u	ncovered (including	off-site borrow a	nd waste areas):			
	Amount o	f fee enclosed \$						
	Has an ero	sion and sediment	ation control plan b	een filed? Yes	No			
	Enclosed							
8.	Person to	contact should sed	ment control issues	arise during land	l-disturbing activity	у.		
	Name		Telephon	e				
9.	Landowner(s) of Record (Use blank page to list additional owners):							
	Name(s)							
				Cu	nrrent Street Addre	ss		
10.								
10.				Page No				
<u>Part B.</u>	Person(s)	or firm(s) who are persons or firms):	financially responsi	ble for this land-o	disturbing activity	(Use a blank page to	list	
	Name of I	Person(s) or Firm(s)					
		Current Mailing Ad	dress	Cu	rrent Street Addre	ss		
	City	State	Zip	City	State	Zip		
	Telephone	<u> </u>		Telephone				

	e				
Mail	ing Address		Str	eet Address	
City	State	Zip	City	State	Zip
·			Talanhona	2	•
assumed nam	e, attach a copy of	the certificate	rtnership or other pof assumed name. I e Registered Agent	f the Financially	
Name of Reg	istered Agent				
Mail	ing Address		Str	eet Address	
City	State	Zip	City	State	Zip
Telephone			Telephone _		
Telephone The above info under oath. (Thin-fact or if not instruments for	rmation is true and his form must be sig an individual by an	correct to the gned by the fire officer, directionsible personsible	•	dge and belief and e person if an ind stered agent with	l was provided by nividual or his attornation
Telephone The above info under oath. (Thin-fact or if not instruments for any change in t	rmation is true and his form must be sig an individual by an the financially resp he information pro-	correct to the gned by the fire officer, directionsible personsible	Telephone _ best of my knowled nancially responsible tor, partner, or regi	dge and belief and e person if an ind stered agent with de corrected infor	l was provided by nividual or his attornation
Telephone The above info under oath. (Thin-fact or if not instruments for	rmation is true and his form must be sig an individual by an the financially resp he information pro-	correct to the gned by the fire officer, directionsible personsible	Telephone _ best of my knowled nancially responsible ctor, partner, or regi on). I agree to provid	dge and belief and e person if an ind stered agent with de corrected infor	l was provided by nividual or his attornation
Telephone The above info under oath. (The in-fact or if not instruments for any change in the signature Type or print national forms of the signature	rmation is true and his form must be sig an individual by an the financially resp he information pro-	correct to the gned by the fin officer, directionsible persovided herein.	Telephone _ best of my knowled hancially responsible tor, partner, or regi on). I agree to provide	dge and belief and e person if an ind stered agent with de corrected infor	I was provided by n ividual or his attorn authority to execute mation should there
Telephone The above info under oath. (The infact or if not instruments for any change in the signature Signature State of North C	rmation is true and his form must be signal an individual by an other financially respective information produced in the information produced in the information in the information in the information produced in the	correct to the gned by the fin officer, directionsible persovided herein.	Telephone _ best of my knowlector, partner, or region). I agree to provide	dge and belief and e person if an ind stered agent with de corrected informity	l was provided by nividual or his attornauthority to execute mation should there

APPENDIX E

PRELIMINARY PLAT CHECKLIST

FOR SUBDIVISIO	N RECORD DATE SUBMITTED
NAME OF SUBDI	VISION
LOCATION	
OWNER	
LAND PLANNER	ADDRESS
SURVEYOR	ADDRESS
CHECKLIST	
1.	Surveyor shall submit CHECKLIST with signed certification stating that plat complies with Subdivision Regulations.
2.	Vicinity map embracing subdivision and surrounding area.
3.	SCALE: 1" = 100' or larger. In EXTREME cases may be 1" = 200'. One (1) reproducible 11"x 17" or smaller copy of plat.
4.	Name of subdivision and owner.
5.	North point, graphic scale, date.
6.	Boundaries of the tract shown with distances and approximate acreage.
7.	Names of adjoining property owners or subdivisions.
8.	The locations of existing sewers and water facilities and other utilities if any.
9.	The locations of existing streets, easements, bridges, culverts, watercourses, etc.
10.	Name, location and approximate dimensions of proposed streets, easements, parks and reservations, lot lines, etc.
11.	Proposed lot lines, building lines and approximate area.
12.	Lot numbers, if any.
13.	Types of proposed utilities shown or described.
14.	Proposed minimum building setbacks (typical section).
15.	Location of existing water areas/floodway if applicable as delineated by the county floodway boundary and flood insurance rate maps.
16.	Upon submission of Preliminary Plat, 3 copies of a sufficient soil erosion plan shall be submitted to the soil erosion coordinator.
17.	This plat conforms to general requirements and minimum design standards.

18.	Evidence of NCDOT driveway connection permit.
19.	Evidence of access right-of-way.
20.	Statement of average cross slope if applicable.
COMMENTS:	

APPENDIX F

FINAL PLAT CHECKLIST

FOR SUBDIV	ISION RECORD DA	TE SUBMITTED
PRELIMINAR	Y APPROVAL DATE	
NAME OF SU	BDIVISION	
LOCATION _		
OWNER	ADDRESS	TEL
ENGINEER _	ADDRESS	TEL
SURVEYOR _	ADDRESS	TEL
CHECKLIST		
1.	Submitted to the Planning Staff within 18 months of prior to the scheduled meeting of the Planning Bo	
2.	Eight (8) copies of final plat. One reproducible (Se reproducible 11"x 17" or smaller copy of plat.	epia) and seven paper copies. One (1)
3.	A sketch vicinity map showing location in relation	to the surrounding area.
4.	SCALE: 1" = 100' or larger.	
5.	Names, right-of-way, lines and easements of stree	ets and roads.
6.	Minimum building setback lines when applicable.	
7.	Lot lines, numbers, and/or tract numbers.	
8.	Reservations, easements, public areas, of sites fo explanation of purpose.	or other than residential use with
9.	North point, graphic scale, date.	
10.	Location and description of monuments.	
11.	Names and location of adjoining subdivisions and adjoining unsubdivided property.	streets and the location and ownership of
12.	Conforms to general requirements and minimum of	design standards.
13.	Required improvements have been made or \$	bond posted.
14.	Required certificate for Recordation.	
15.	Location of existing water Areas/Floodway if Boun	dary and Flood Insurance Rate Maps.
16.	Types of proposed utilities shown or statement the approved for septic tank use by Appalachian Distr	

	17.	Density in units per acre.
	18.	Culvert/drainage facility location and size.
	19.	Variances granted, if any.
		D INSPECTION (DATE)
COMME	NTS:	

APPENDIX G

SUBDIVISION SPECIFICATIONS CHECKLIST

 _ 1.	Plat fee paid.
 _ 2.	Variance requested in writing.
 _ 3.	Bond to be submitted.
 _ 4.	Meets floodplain regulations.
 _ 5.	Acceptable average cross slope.
 _ 6.	Roads:
 _ a)	State
 _ b)	County. If County then:
	Meets criteria permitting county standardsMeets right-of-way requirementsMeets road bed requirementsSufficient drainage providedMeets grade requirementsMeets curve radius requirementsSufficient turnarounds providedMeets bridge requirements.
 _ c)	Access road meets right-of-way requirements.
 _ 7.	Lots: Meet frontage requirementsMeet area requirementsPanhandles usedMeet access requirementsPrivate drives used.
 _ 8.	Meets building setback requirements.
 _ 9.	Sufficient erosion control plan submitted.
 _ 10.	Property owners association rules established.
11	Compliance with other applicable local ordinances (zoning, etc.)

APPENDIX H

METHOD OF DEFINING SLOPE

The chief source of information for determination of slope is a contour map. The contour map supplies the necessary data for using the following formula to determine the average slope of a parcel:

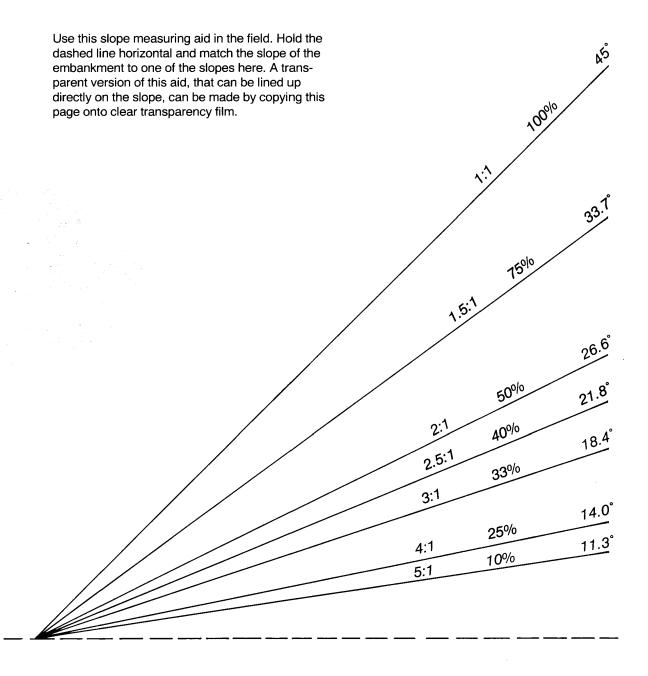
$$S = A$$

Where .0023 is a conversion factor, of square feet to acres, "I" is the contour interval (or the distance between adjacent contour lines on the map) in feet, "L" is the total length of the contour lines within the subject parcel, and "A" is the area in acres of the subject parcel.

- Step 1. Determine "I", the contour interval, by examining the interval, using the key on the map. For purposes of this example, an interval of five feet is used. (To achieve accuracy within one percent, the contour interval must be 10 feet or less).
- Step 2. Determine "L", the total length of the contour lines within the subject area, by tracing each line with a planimeter or similar device and converting to feet. In this example, "L" is 1,000 feet.
- Step 3. Determine "A", area (in acres) from the development plans or permit application. In this example, "A" is 5 acres.
- Step 4. Determine "S" by using the equation:

NOTE: Other methods of calculating average cross slope - using computer mapping/GIS technology - may be acceptable.

Slope Measurement



APPENDIX I

MINOR MAINTENANCE CHECKLIST

A. Bridge Approach

1. Check Signs on both ends of bridge.

Warning and Information Signs (straighten, clean, and cut weeds).

Bridge End Markers (clean and visible).

Check Guard Rails along approach (repair and straighten).

2. Clear Weed, Brush, and Overhanging Limbs.

Require clear visibility of bridge.

Police and clean area around bridge.

Remove all debris from site.

B. Side Ditches and Stream Channel

- 1. Clear side ditches of all brush, weeds and debris.
- 2. Clear debris and obstructions from stream channel through full width of R.O.W.
- 3. Eliminate all brush growing under the bridge.

C. Erosion of Bridge Approach

- 1. At gutter line on shoulder fill any eroded areas.
- 2. At gutter line, build (if needed) paved channel to carry water to side ditch at non-erosive velocity.
- 3. Check shoulders for erosion signs fill and tamp erosion channels.

D. Condition of Approach Road Traffic Lanes

- 1. Fill all ruts.
- 2. Check transition from road to bridge must be smooth.
- 3. Build short bituminous ramp to provide transition in difficult cases.

E. Bridge Structure

1. Cleaning Deck

Clean all dirt, gravel, trash and debris from deck. Clear all gutters and all drainage outlets. Remove any obstructions causing ponding of water. Direct deck drains away from all structural components.

2. Deck Maintenance (Wood Decks)

Check transverse planking for breaks, rotting, or any weakness. Replace individual planks if needed. Check longitudinal "tread" planks for damage, excessive wear, breaks, shattering, looseness or rot. Replace damaged planks - re-nail old planks if required. Pull any protruding nails and replace.

3. Deck Maintenance (Concrete Decks)

Clean, check depth, and flush all open cracks. Dry such cracks and fill totally with liquid asphalt or other such sealing compound. Make notes on any system of patterned crack and report them to road supervisor. For small shrinkage cracks (those not fully opened) check with road supervisor about a spray coat sealant. Pop-outs, surface deterioration, or chuck holes in deck must be cleaned thoroughly and packed smooth with bituminous road surface mixture. Provide a mechanical "lock" to hold patch in place. Eliminate "low" spots to prevent water ponding.

F. Expansion Joints

Deck expansion joints should be identified and cleaned. Remove dirt, gravel, debris and other obstructions from expansion joint opening. Do this when bridge is cool so joint is as wide open as possible. For open expansion joint slot, fill the opening with an elastic joint sealer compound or a special compressible composite joint filler. For plate covered joint slot, clean the sliding surface of any obstructions and treat sliding surface if necessary to make it free operating.

G. Bridge Structural Components

1. Truss Bridges

Clear debris from truss joints, flanges of truss members, or any pockets that have collected debris, gravel or dirt.

2. Girders and Beams

Clear any debris found on flanges or on any bracing occurring on the structure.

Handrails and Curbs

Repair any bent, broken, or missing parts of the bridge handrail or curbs.

4. Bearing Devices

Bearing devices are points where bridge structure is attached to the substructure (piers, abutments, or other supports). Identify the "fixed" and movable bearings. Clear all dirt, disintegrated concrete, debris of any kind which collects around the bearings - fixed or movable. Especially clear any obstruction that would prevent movable support from being able to function. Once cleared, spray with oil to prevent rusting and to assist movement.

H. Substructure

1. Abutments

Note cracking of main wall or wing wall. Assess serious movement of any part of the abutment. Report out-of-plumb components and any serious deterioration of the abutment. Note any erosion of stream that may undermine the abutment, and eliminate cause. Fill and tamp any rodent holes along base of the abutment and its wing walls.

Piers

Note and correct any water drainage on pier or the pier cap. Note any cracks or deterioration of pier. Repair where possible. Check for undermining of pier foundation and correct cause if possible. Check pier for "plumb-ness" or any signs of movement.

Source: Minor Maintenance Manual For County Bridges, Highway Extension and Research Project for Indiana Counties and Cities, Purdue University, 1984.

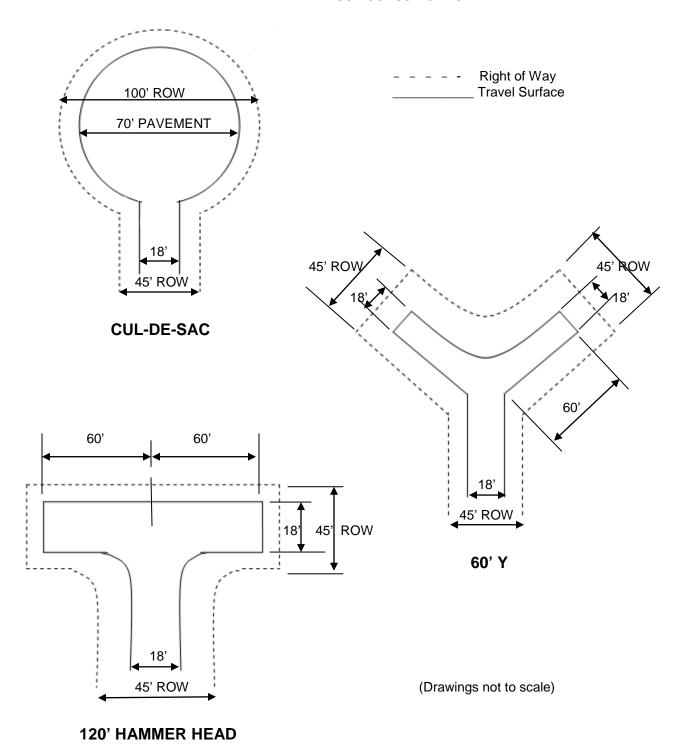
APPENDIX J

BUFFERING AND SCREENING

- (A) Where a commercial or multi-family use PUD is proposed adjacent to a single family residential use, side and rear yard setback of 30 feet shall be observed for buildings, parking, or storage. This area is to be used as a buffer and shall be landscaped as follows. Buffers shall consist of plantings of evergreen and/or deciduous trees spaced no more than thirty (30) feet apart. Such trees shall be at least six to seven (6-7) feet tall for evergreens and six to eight (6-8) feet tall with a one and one half (1-1/2) inch caliper (trunk diameter 6 inches above grade) for deciduous trees at time of planting and shall reach a height of no less than twenty (20) at maturity. Where utility easements conflict with this height requirement, the requirement may be lessened at the discretion of the Watershed Administrator. Planning Staff. In addition, plantings of low growing shrubs, and/or trees shall be placed at ten (10) foot intervals. Plantings within buffer zones shall be staggered unless topography is prohibitive. No planting shall be placed in the road right-of-way. Lists of recommended plantings are available from the Planning and Inspections Department.
- (B) Where a commercial or multi-family use PUD is proposed adjacent to a commercial or multi-family use side and rear yard setback of 15 feet shall be observed for buildings, parking, or storage. This area is to be used as a buffer and shall be landscaped as follows. Buffers shall consist of plantings of evergreen and/or deciduous trees spaced no more than thirty (30) feet apart. Such trees shall be at least six to seven (6-7) feet tall for evergreens and six to eight (6-8) feet tall with a one and none half (1-1/2) inch caliper for deciduous trees at time of planting and shall reach a height of no less than twenty (20) feet at maturity, except as described in section 602(A). In addition, permanent ground cover such as grasses shall be established.
- (C) Walls, fences, earthen berms, or other natural features may be used in combination with or in lieu of planted buffers if approved as part of a permit. Considerations include but are not limited to:
 - (1) Any existing significant vegetation within the buffer(s) may be preserved and credited towards meeting the standard for the required buffer. Existing fences, berms and or walls within the buffer(s) may be used to fulfill the standards set forth for the buffer providing these elements are healthy and in a condition of good repair. Chain link fencing is not acceptable in meeting the performance criteria of this ordinance.
 - (2) Installation of supplemental vegetation and/or site features may be required at the time of site plan review, if existing vegetation and/or site features within the buffer do not meet or exceed the requirements of this ordinance.
- (D) Open storage areas, exposed machinery and outdoor areas used for the storage and collection of rubbish must be visually screened from roads and surrounding land uses. Suitable types of screening include opaque wood fences and dense evergreen hedges of six (6) feet or more in height.

NOTE: These are excerpts from Watershed Zoning Ordinance, use that which is applicable.

APPENDIX K FIRE APPARATUS ACCESS ROADS



APPENDIX L

POLICY STATEMENT AFFORDABLE WORKFORCE HOUSING

Background

The generally accepted definition of affordability is for a household to pay no more than 30 percent of its annual income on housing. An estimated 12 million renter and homeowner households now pay more than 50 percent of their annual income on housing. The lack of affordable housing is a significant hardship for low-income and working households and prevents them from meeting other basic needs, such as food, clothing, transportation and medical care.

Availability of housing for all income levels is critical for balanced and healthy growth of the County. Employers seeking to locate in Watauga County need to first attract and then maintain a workforce. A key component to workforce recruitment and retention is affordable and centrally located housing. Job satisfaction becomes more of a challenge when workers can only find affordable housing by living far from their jobs and enduring long commutes.

Policy

The county will seek to work with the developers and nonprofit housing organizations to provide for affordable units in developments and ensure that such units are compatible with other homes in the development. Affordable units should include both units for sale and units for rent. Developers should promote a design criterion that disperses affordable homes throughout a development and encourages a variety of housing types.

Streamlined Permitting Process

Improved coordination of the permitting process at the state and local levels could result in lower housing costs. The permitting process often involves dealing with city, county and state approval boards, all of which require a variety of permits and approvals (i.e. – fire protection, sewer hookup, plumbing, environmental, road construction, electrical, building, etc.). Often the various levels of governmental authorities do not have effective communication and co-approval systems, which cause can unnecessary delays, increase construction costs and ultimately hinder affordable housing.

Density

Real estate of all types flourishes best in livable communities that offer a high quality of life at a reasonable cost. Livable communities offer a variety of affordable housing choices, good schools, quality public services, open space, and a strong employment base. One of the most challenging aspects to promoting these essential livable community elements is density. Building at higher densities in the appropriate locations is vital to provide greater choice and affordability in housing.

Employer-Assisted Housing

Employer-assisted housing (EAH) refers to benefits that enable employees to purchase homes or secure affordable rental housing, often within designated neighborhoods located near the workplace. Benefits can take a number of forms, including grants or forgivable loans for down payments and closing costs, reduced-cost financing, and matched savings plans. Providing an EAH benefit can help employers reduce turnover, leading to lower training and hiring costs. In addition, EAH can increase loyalty and morale, support bottom-line business goals, and strengthen links with the local community.

APPENDIX M

DEVELOPER AUTHORIZATION FORM

For projects being developed by person(s) other than land owner(s)

Name of Project:		
Land Owner(s)		
Developer(s)		
	loper(s) is/are authorized to sub n behalf of the above-named La	t to Watauga County fo
Land Owner(s) Signatur	Э	Date

MINUTES

WATAUGA COUNTY PLANNING BOARD June 19, 2017

Members Present: Ric Mattar, Neil Hartley, Nikki Robinson, Patrick Morgan, Todd Castle, Jamey Hodges

Staff Present: Joe Furman, John Spear

The Watauga County Planning Board was called to order by Chairman Mattar at 5:34 p.m. in the Commissioners Board Room, Administration Building.

The minutes of the April 17, 2017 regular meeting were approved as written.

MOTION: Hartley; 2nd; Morgan

VOTE: Aye - 5

Nay - 0

Abstain - 1 (Hodges - not present at April meeting)

Ordinance to Govern Subdivisions and Multi-Unit Structures: Mr. Furman informed the Board that the draft amendment to the Ordinance was presented at the Board of Commissioner's May 16, 2017 public hearing. During the hearing, concerns were expressed by Commissioners and members of the public primarily regarding the proposed 33% green space requirement and the 2:1 slope requirement. Those speaking at the hearing were of the opinion that these provisions were too strict and add unnecessary expense. Former Planning Board member Jim West submitted written comments and questions. Following the hearing, the Commissioners referred the ordinance back to the Planning Board to consider and address the concerns and Mr. West's submittal. In addition, Furman noted new legislation (SL 2017–10) has been enacted pertaining to "expedited review" of certain subdivisions. That legislation will become effective on July 1, 2017. Mr. Furman discussed the proposed language and recommended the Board add the "expedited review" requirement into the Minor Subdivision section of this ordinance.

Following discussion, Mr. Mattar called for a motion.

MOTION: Morgan; 2nd; Hartley

VOTE: Aye - 6

Nay - 0

Absent - 1(Scanlin)

The Board discussed the proposed 33% minimum green space requirement and reviewed a staff summary of the amount of green space that has been provided in several recent PUD's. The summary included PUD's both small and large, workforce housing, student housing, and exclusive housing developments. All provided 58% or greater amount of green space. Mr. Furman also provided a Water Supply Watershed map of the County to demonstrate large areas of the County's jurisdiction that already have green space requirements that are much more restrictive than 33%. Watersheds designated by the State as WS-IV have a 64% minimum green space requirement for PUDs and those designated as WS-II have a 88% minimum requirement.

The Board concluded there is a misconception regarding the green space requirement and expanding the definition or introducing additional terminology may provide necessary clarity. Staff agreed to study and draft alternative text. The Board agreed to review alternative language.

The Board next discussed the proposed 2:1 slope requirement and the staff summary regarding this provision. The summary includes provisions found in the North Carolina State Building Code and in the North Carolina Erosion and Sedimentation Control Design Manual that limit cut and fill slopes that can be "safely be retained by vegetative cover" to a maximum of 2:1. Mr. Furman noted the erosion control ordinance requires cut and fill slopes to be no steeper than the "maximum that can be retained by vegetative cover", i.e. 2:1.

Additional site specific engineering and design of adequate structures or devices become necessary when slopes exceed 2:1. This provision is proposed for consistency with existing state requirements and standard engineering practice. The Board agreed to leave this language as is.

The Board discussed the concern raised over the Traffic Impact Analysis provision that allows staff and NCDOT to *waive* the TIA requirement if both the

staff and NCDOT concur that the TIA is unnecessary. This provision provides applicants relief from the TIA requirement. Otherwise, applicants would have to seek a variance in order to get relief. The Board felt this may need to be better explained but can be left as is.

The Board next discussed the concern regarding the setback language. Mr. Furman noted the language is intended to clarify a long-standing Board Policy allowing for a setback variance for structures and lots created prior to the adoption of the ordinance. The purpose of this proposed text is to eliminate unnecessary setback variances. The Board concluded the language is fine as is.

In concluding their review, the Board agreed to allow staff additional time to make recommended revisions and then re-evaluate the proposed text in July.

Corridor Planning: Mr. Furman noted that Appalachian State has offered to provide the services of an intern to begin a GIS-level assessment of existing conditions along the Highway 321 Corridor. Accordingly, the Board's Corridor Committee may want to begin meeting to create a framework for the Highway 321 Gateway Corridor Plan. The Corridor Committee currently consists of Mr. Mattar, Mr. Hodges, and Mrs. Robinson. Following discussion, the Committee members agreed to meet on Wednesday, June 28 at 3:30 pm in the planning office to kick things off.

No further business, the meeting adjourned at 7:00 p.m.

Richard E. Mattar, Chairman

Joseph A. Furman, Secretary

MINUTES

WATAUGA COUNTY PLANNING BOARD July 17, 2017

Members Present: Ric Mattar, Neil Hartley, Patrick Morgan,

Dennis Scanlin, Nikki Robinson

Staff Present: Joe Furman, Chris Grubb

The Watauga County Planning Board was called to order by Chairman Mattar at 5:35 p.m. in the Commissioners Board Room, Administration Building.

The minutes of the June 19, 2017 regular meeting were approved as written.

MOTION: Morgan; 2nd: Robinson

VOTE: Aye - 4

Nay - 0

Absent - 2

Abstain - 1(Scanlin, not present June 19)

The Board resumed discussion of proposed amendments to the Ordinance To Govern Subdivisions and Multi-Unit Structures, specifically wording in Articles VIII and X regarding common, open, and green space, and clarifying wording in Article VII and Appendix B regarding drainage of surface water. Staff recommended that roads, parking and buildings not be included in open space calculations and that septic system and well areas be included. The Board decided to also include, as examples, outdoor recreation areas and picnic shelters and similar structures. The Board voted to recommend the proposed amendments, including tonight's changes, to the Board of Commissioners.

MOTION: Morgan; 2nd: Hartley

VOTE: Aye - 5

Nay- 0

Absent - 2

The Board decided by consensus to present the changes as well as supporting information discussed at the June 19 Planning Board meeting to the Board of Commissioners at the August 15, 2017 Commissioners meeting.

No further business, the meeting adjourned at 6:08 p.m.

Richard E. Mattar, Chairman

Joseph A. Furman, Secretary



WATAUGA COUNTY

Department of Planning & Inspections

331 Queen Street Suite A • Boone, North Carolina 28607

Phone (828) 265-8043 TTY 1-800-735-2962 Voice 1-800-735-8262 or 711 FAX (828) 265-8080

Memorandum

June 9, 2017 Date:

Planning Board To:

From: Joe Furman, Directon

RE: Proposed amendments to subdivision regulations

The Board of Commissioners held a public hearing May 16th on the proposed amendments to the Ordinance to Govern Subdivisions and Multi-Unit Structures. At the conclusion, the Commissioners referred the ordinance back to the Planning Board for further consideration. During the hearing, three people spoke and two Commissioners expressed concerns. One of the speakers was former Planning Board Jim West; he submitted questions and comments which the Commissioners referred to the Planning Board. Those questions and comments with staff responses are attached. The concerns were over the proposed 33% green space requirement and the 2:1 slope requirement; the opinion of those who spoke was that these requirements are overly strict and will be costly. Following are staff responses to those points.

33% green space. Currently the ordinance states "Common land must be an essential element of the PUD, provided in lieu of standard individual lots." There are at least 3 purposes in mind: 1) the developer is giving something in return for the density bonus s/he received, 2) the individual owner is receiving access to common/open/green space to compensate for having no lot or a very small lot, and 3) since Watauga County is rural, it is important to try to maintain a rural "feel" even in a PUD, which could be located anywhere in the county. The current wording does not specify an amount of common land to be provided; the proposed amendment is an attempt to quantify the requirement. 33% is the amount of density bonus allowed, so 33% is the proposed amount of green space to be required. As can be seen in the attached materials, 33% is a minimal requirement. We may want to discuss alternative terms to green space as mentioned in the attachment.

2:1 Slope. Currently the ordinance simply references the erosion control ordinance, which states that the "angle for graded slopes and fills shall be no greater than the angle which can be retained by vegetative cover or other adequate erosion control devices or structures." Generally speaking, a 2:1 slope is the angle which can be retained by vegetative cover, which is preferred. The "other adequate erosion control devices or structures" are what is described in the proposed wording -"Innovative designs exceeding the slope standards......." A discussion of the 2:1standard is attached. See also the Grade Comparison Chart, which is an appendix to the ordinance. A 2:1slope is a 50% slope; for comparison purposes, the steepest road the ordinance permits is 18%.

<u>Draft of Ordinance to Govern Subdivisions and Multi-Unit Structures</u> <u>COMMENTS AND QUESTIONS:</u>

Article VII - Subdivision General Requirement and Minimum Standards of Design-

1. [70.03 Driveway Connection Permit] A driveway connection permit issued by NC Department of Transportation shall be obtained. A Traffic Impact Analysis shall be required from the applicant under the following circumstances, unless *the Planning Staff and NCDOT concur* that one is unnecessary:

Why must BOTH Staff and NCDOT concur that one is unnecessary? What is the timing and mechanism by each for reviewing IF a Traffic Impact Analysis is required?

ANSWER: BECAUSE WE WANT TO BE IN AGREEMENT WITH THE NCDOT STAFF. DRIVEWAY CONNECTION PERMITS ARE ALWAYS APPROVED JOINTLY BY LOCAL GOVERNMENTS AND NCDOT. REVIEW OF THE ANAYLSIS IS NOT ANTICAPED TO EXTEND THE TIME OF THE PERMIT REVIEW PROCESS. IT ALLOWS FOR THE POSSIBILITY TO NOT REQUIRE ONE EVEN IF THE "FOLLOWING CIRCUMSTANCES" CALL FOR ONE, THEREBY PROVIDING RELIEF, NOT DELAY.

2. [70.03 Traffic Impact Analysis not required if...] (4) The Planning Staff determines that the proposed project will have a potential negative impact on the public road system due to the size of the project or existing transportation system or determines that there are safety concerns with the

Won't ANY vehicle entering a street become a "potential negative impact on the public road system"??

ANSWER: NO. THE REST OF THE SENTENCE HAS TO BE INCLUDED TO PUT THIS PROVISION IN PROPER CONTEXT. THE FULL TEXT READS: (4) THE PLANNING STAFF DETERMINES THAT THE PROPOSED PROJECT WILL HAVE A POTENTIAL NEGATIVE IMPACT ON THE PUBLIC ROAD SYSTEM DUE TO THE SIZE OF THE PROJECT. CONSIDER ALSO THAT THE PLANNING STAFF REGULARILY CONSULTS WITH THE NCDOT AND HAVE TO CONCUR ON THE ISSUE OF THE TIA, AS PROVIDED FOR IN THE PREVIOUS ANSWER.

3. [70.12 General Requirements, Erosion Control] [B the following language should NOT be indented. It should not be a part of 70.12 B Maximum fill slopes...] Innovative designs exceeding the slope standards specified herein may be approved when accompanied by a site-specific subsurface investigation, report and recommendation performed by a registered professional engineer competent in geotechnical engineering. In any event, all grades shall be sloped to drain surface water away from buildings, pavements, slopes and structures. How can ALL grades be sloped away from these? Where can surface go? Water MUST be directed to sloped surfaces OR it will stagnate.

ANSWER: PERHAPS A NEW SECTION AS FOLLOWS:

- 70.13 <u>Grading</u>. The grading plan and specifications controlling execution of land-disturbing activities shall adhere to the following standards:
 - 70.131. Maximum cut slopes shall be 2h:1v.
 - 70.132. Maximum fill slopes shall be 2h:1v.

Innovative designs exceeding the slope standards specified herein may be approved when accompanied by a site-specific subsurface investigation, report and recommendation performed by a registered professional engineer competent in geotechnical engineering. In any event fall grades shall be sloped to drain surface water away from buildings, pavements, slopes and structures, as applicable.

THE PROVISION TO SLOPE GRADES TO DRAIN SURFACE WATER AWAY BUILDINGS, SLOPES, ETC. RELATES TO THE CONTROL OF SURFACE WATER FROM THE BEGINNING OF THE DEVELOPMENT PROCESS. THIS PROVISION WAS RECOMMENDED TO PROTECT THE PROPOSED DEVELOPMENT AND ADJOINING PROPERTY FROM SEDIMENT DAMAGE CAUSED BY SURFACE WATER RUN-OFF. SURFACE WATER RUN-OFF FROM UNDISTURBED AREAS IS DIVERTED FROM DISTURBED AREAS AND SEDIMENT-LADEN WATER IS DIVERTED TO SEDIMENT BASINS. NUMEROUS RUN-OFF CONVEYANCE METHODS ARE USED IN EROSION CONTROL TO DIRECT SURFACE WATER TO DESIRABLE LOCATIONS INCLUDING TEMPORARY AND PERMANENT DIVERSIONS; GRASS-LINED, RIP-RAP-LINED, OR PAVED SWALES; TEMPORARY SLOPE DRAINS; TEMPORARY BASINS; ETC. THE BUILDING CODE REQUIRES "POSITIVE DRAINAGE" FROM BUILDINGS. PARKING LOTS WILL GENERALLY BE SURROUNDED BY DITCHES, WHICH ARE LOWER THAN THE LOT; NOBODY WOULD BUILD A BULDING OR PARKING LOT WITH A SLOPE GOING ALL THE WAY TO THE EDGE OF THE STRUCTURE.

IN ADDITION, NC BUILDING CODE §J109 REQUIRES DRAINAGE SYSTEMS AND TERRACING ON ALL SLOPES EXCEEDING 3:1 TO CONTROL SURFACE WATER RUN-OFF AND DEBRIS. TERRACES MUST BE A MINIMUM OF 6' IN WIDTH AND SPACED AT 30' VERTICAL INTERVALS ON BOTH CUT AND FILL SLOPES. ALL TERRACES MUST HAVE DRAINAGE SWALES OR DITCHES WITH MINIMUM GRADIENTS DEPENDING UPON THE CHOOSEN MATERIALS. THESE STANDADS ARE MANDATORY UNLESS AN ALTERNATIVE DESIGN IS PREPARED BY A REGISTERED DESIGN PROFESSIONAL.

4. [Table 2 Building Setback Requirements][Language is not clear about setbacks] 7. Pre-existing Situations. Setback requirements contained herein are *not applicable to structures and lot lines which pre-existed this ordinance* and/or pre-existed the subdivision of the land upon which the structures are located. The setbacks contained herein shall apply to any new or rebuilt structures located on the subject land. What setbacks apply for an existing building just added on but not rebuilt? What setbacks apply for pre-existing structure and lots?

ANSWER: THE NC RESIDENTIAL CODE REQUIRES ONLY MINIMAL SETBACKS FOR AN ADDITION TO AN EXISTING BUILDING OR FOR A NEW BUILDING LOCATED ON A PRE-EXISTING LOT (OR PROPERTY NOT LOCATED IN A SUBDIVISION FOR THAT MATTER). THERE WOULD BE NO SETBACK REQUIREMENTS FOR A PRE-EXISTING STRUCTURE OR PRE-EXISTING LOT USED FOR SINGLE-FAMILY PURPOSES BEYOND THOSE ALREADY REQUIRED BY THE RESIDENTIAL CODE. THIS PROVISION CODIFIES THE LONG-STANDING POLICY OF THE PLANNING BOARD. THE PURPOSE IS TO ELIMINATE UNNECESSARY VARIANCES.

ARTICLE VIII - PLANNED UNIT DEVELOPMENT

5. [81.01 Minimum Requirments] g) Grading and erosion control shall be undertaken in accordance with Section 70.12. See comments at 70.12

ANSWER: SEE PRIOR ANSWER.

6. [81.02 Land Development Standards] A minimum of thirty three percent (33%) of the total land area must be dedicated permanent green space. Road and parking areas are not included in common land for purposes of this subsection. Permanent Green Space is not defined. A definition of Green Space could help differentiate between Green Space Open Space and Common Area. Perhaps a description of what can count as green space and what other uses are permitted and prohibited could help understand this standard

ANSWER: GREEN SPACE INCLUDES ANY UNDERGROUND SEWER AND REQUIRED AREA AROUND WELLS. ALTERNATIVE TO "GREEN SPACE" COULD BE "COMMON AREA" OR, A LIMIT UPON "BUILT-UPON AREA" (SIMILAR TO WATERSHED ORDINANCES) COULD BE USED INSTEAD. "BUILT UPON AREA IS VERY CLEARLY DEFINED IN THE WATERSHED ORDINANCES. ALSO SEE ATTACHMENT.

ARTICLE X - REGULATION OF MULTI-UNIT STRUCTURES

8. [SECTION 103. Standards of Design. 103.01 Density] A minimum of thirty three percent (33%) of the total land area must be dedicated permanent green space. See comments at PUD section 81.02

ANSWER: SEE PRIOR ANSWER. SEE ATTACHMENT.

9. [Section 104 Submission of Site Plans 104.14] Grading and erosion control shall be undertaken in accordance with Section 70.12. See comments at 70.12

ANSWER: SEE PRIOR ANSWER.

APPENDIX

10. [Appendix B, II Mandatory Standards for Land Disturbing Activity] No land disturbing activity subject to this article shall be undertaken except in accordance with the following mandatory requirements: The Appendix does NOT have an article number. To which article number do these standards apply?

ANSWER: THIS APPENDIX IS AN EXCERPT FROM THE EROSION CONTROL ORDINANCE

11. [Appendix B, II Mandatory Standards for Land Disturbing Activity – a. Buffer Zone – 5 a. Graded Slopes and Fills] **See comments at section 70.12**

ANSWER: SEE PRIOR ANSWER

GREEN SPACE PROVISION SUMMARY

EXAMPLES

1. Workforce Housing Development:

Greenwood PUD Habitat for Humanity

Proposed: 30 Single-Family Homes

Parcel Size: 20.6 Acres

Average Cross-Slope: 23%

Density Allowed: 2.26 Units/Acre Density Proposed: 1.7 Units/Acre

Private 450 LF X 10' 4,500 SF

Common Area Remaining 783,066 SF or **87.3%**

2. Exclusive Housing Development (Small):

Turtle Creek PUD Phase 1

Proposed: 24 Single-Family (12 Duplex) Homes

Parcel Size: 25.7 Acres

Average Cross-Slope: 11%

Density Allowed: 2.26 Units/Acre Density Proposed: .94 Units/Acre

Gross Land Area: 25.7 acres x 43,560SF/Ac 1,119,492 SF

Housing: 12 Duplex Homes (w/Parking)

12 x 8,350SF 100,200 SF

Roadway: County Std. 3,300LF x 18' 59,400 SF

Common Area Remaining 959,892 SF or **85.7%**

3. Exclusive Housing Development (Large):

Sweet Grass PUD Excluding 89 Conventional Single Family Lots)

Proposed:

48 Single-Family Cabins

36 Town Homes

Parcel Size:

184 Acres (Excluding 90 Acres – Conventional SF)

Average Cross-Slope: 13%

Density Allowed:

2.26 Units/Acre .46 Units/Acre

Density Proposed: Gross Land Area:

184 Acres x 43,560SF/Ac

8,015,040 SF

Total Impervious Area: 7.5% or 13.8 Ac

601,128 SF

(Housing/Roadway/Walkways)

Common Area Remaining

7,413,912 SF or **92.5%**

4. Student Housing Development (Large):

Cottages of Boone PUD

Proposed:

196 Single-Family Units

Parcel Size:

71 Acres

Average Cross-Slope: 34.6%

Density Allowed:

4 Units/Acre

Density Proposed:

2.76 Units/Acre

Gross Land Area:

71 Acres x 43,560SF/Ac

3,092,760 SF

Total Impervious Area: 16% or 11.36 Ac

494,842 SF

(Housing/Roadway/Parking/Walkways)

Common Area Remaining

2,597,918 SF or **84%**

OTHERS

Random PUD files were pulled and cursory analysis of open space provided was done.

Apple Ridge 64% + open space

Forest at Crestwood 75% open space

Howard's Creek Apartments 58% open space

Rich Mountain Townhouses 92% open space

Riverside Log Cabins 64% + open space

Silo Ridge 75% open space

2:1 SLOPE

2012 NC BUILDING CODE

§J104.3 Geotechnical shall be provided <u>unless</u> the building code official determines that a report is not necessary due to the nature of the work.

§J106.1 Maximum of cut surfaces shall be no steeper than 2:1 unless the owner provides a geotechnical report.

Exception (1): 1.5:1 cut slope less than 8 feet in height can be approved by the building code official when:

- 1. It is not intended to support structures or surcharges.
- 2. Ground water is not encountered.
- 3. It is adequately protected against erosion (i.e. use appropriate RECP).

<u>Exception (2)</u>: A cut surface in bedrock shall be permitted at a slope of 1:1.

§J107.6 Fill slopes steeper than 2:1 shall be justified by a geotechnical report or engineering data.

NC EROSION AND SEDIMENT CONTROL DESIGN MANUAL

Chapter 3 Vegetative Considerations

Most surface soils in the Mountain Region are highly eroded and shallow. Steep slopes (greater than 2:1) with shallow, highly eroded soils create a major problem for vegetation establishment.

Chapter 5 Overview of Erosion and Sedimentation Control Practices Slopes steeper than 3:1 require special surface roughening (Practice 6.03) to help control erosion, aide in establishment of vegetation, and promote infiltration. It is difficult for bulldozers, tractors, etc. to access slopes greater than 3:1 to properly prepare the soil and to maintain permanent vegetation. Topsoil (Practice 6.04) provides the major zone for root development. However, topsoil should <u>not</u> be placed on slopes greater than 2:1 to avoid slippage.

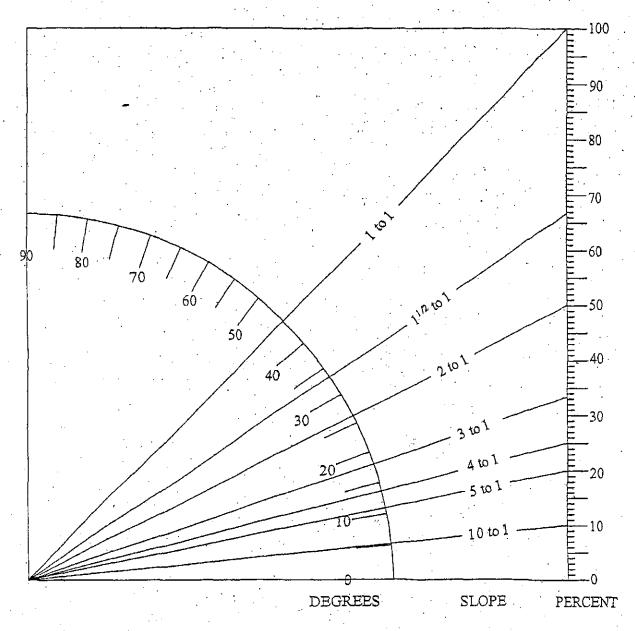
Permanent seeding of grasses and legumes is the most common and economical means for establishing protective ground cover. Permanent seeding (Practice 6.11) of slopes requires a protective cover of mulch until grass becomes established. It is especially critical for mulch to be held in place on slopes greater than 2:1 in order to protect the soil surface. Rolled erosion control products (RECP) should be used to establish vegetative stabilization when 2:1 slopes having more than 10 feet of vertical relief is proposed. Many types of RECP's (Practice 6.17) are used to hold seed and mulch in place. The correct product selection and the proper installation method are critical to the overall success of the project. No tow sites are the same. Product selection is based upon criteria specific to each site, such as slope steepness, in situ soils, aspect, slope length, and overall vertical relief. It takes a qualified design professional familiar storm water calculations and product specifications to make that determination.

Chapter 6 Practice Standards and Specifications

Use slope breaks (benches) to reduce the length of cut and fill slopes. Steep slopes (2:1) require benches spaced no further than 20' apart (Practice 6.02). Finished cut and fill slopes, which are to be vegetated with grass and legumes, should not be steeper than 2:1. Slopes to be maintained by tractor or other equipment should not be steeper than 3:1.

Calculating Slope

GRADE COMPARISON CHART





AGENDA ITEM 7:

SANITATION MATTERS

A. Bid Award Request for Recycling Roll Off Truck

MANAGER'S COMMENTS:

Mr. JV Potter, Operations Service Director, recently solicited bids for a 2018 recycling roll off truck. Five (5) bids were received with Transource (State contractor vendor) submitting the lowest bid in the amount of \$155,417.

Board action is required to award the bid for a 2018 MAC recycling roll off truck from Transource in the amount \$157,423 which includes taxes and tag.

MEMO

August 7, 2017

To: Deron Geouque, County Manager

From: JV Potter, OSD

Re: Recycling Roll Off truck



Listed below are Sanitation Department's bids received for the Recycling Roll Off Truck:

BIDDER	AMOUNT
MHC Kenworth	\$184,981.65
Carolina Environment	\$164,244.00
Transource	\$161,539.00
Piedmont Peterbilt	\$161,000.00
State Contract	\$155,417.00
Transource	

There are sufficient funds within Sanitation Department's budget to cover the cost of the Recycling Roll off truck. I would like to recommend the Board accept the state contract bid from Transource in the amount of \$155,417.00 (price includes 5 year/60,000 mile warranty) and authorize the Sanitation Department to proceed.

Please advise.

AGENDA ITEM 7:

SANITATION MATTERS

B. Bid Award Request for Tilt Trailer

MANAGER'S COMMENTS:

Mr. Potter will present bids for a new 2018 tilt trailer. Three (3) bids were received with Carolina Cat being the lowest responsive bidder in the amount of \$25,000. The trailer will be utilized to haul the County's backhoe, bulldozer, and other equipment as necessary.

Board action is required to accept the bid from Carolina Cat for a 2018 Hudson tilt trailer in the amount of \$25,756 which includes taxes and tag.

SANITATION DEPARTMENT

Date: 7/21/2017

To: Deron Geouque, County Manager

From: JV Potter, OSD

Re: Bids on New Tilt trailer



After requesting bids on a New Tilt Trailer, we have received the following proposals:

BIDDER	AMOUNT	
Carolina Cat	\$25,000	
James River	\$32,511	
Hills Machinery	\$27,013	
,		

I would like to recommend the Board accept the bid from Carolina Cat in the amount of \$25,000.00.

There are sufficient funds in the Sanitation budget to cover the cost.

Thank you.

AGENDA ITEM 8:

PROPOSED ADDITIONAL APPROPRIATION OF STATE FUNDS FOR SENIOR CENTERS MANAGER'S COMMENTS:

Ms. Angie Boitnotte will announce that the Project on Aging is eligible to receive an additional \$14,586, in Senior Center funding from the North Carolina General Assembly and the North Carolina Division of Aging. The L.E. Harrill Senior Center is eligible for \$10,939 and the Western Watauga Community Center for \$3,647 of the proposed \$14,586. The amount requires a 25% local match, \$4,862 which is currently in the Agency's existing budget.

Board approval is requested to accept the additional State funding in the amount of \$14,586.



Watauga County Project on Aging

132 Poplar Grove Connector, Suite A • Boone, North Carolina 28607
Website: www.wataugacounty.org/aging angie.boitnotte@watgov.org
Telephone 828-265-8090 Fax 828-264-2060 TTY 1-800-735-2962 Voice 1-800-735-8262 or 711

MEMORANDUM

TO: Deron Geouque, County Manager

FROM: Angie Boitnotte, Director

DATE: August 8, 2017

SUBJ: Request for Board of Commissioners' Consideration: Additional Appropriation

of State Funds for Senior Centers

The Project on Aging received notification that each of the County's two senior centers are eligible to receive Senior Center General Purpose funding in the amount of \$14,586 on a reimbursement basis through an appropriation from the NC General Assembly and the Division of Aging. The L. E. Harrill Senior Center, as a Center of Excellence, is eligible to receive \$10,939 which requires a 25% local match of \$3,646. The Western Watauga Community Center is eligible to receive \$3,647, which requires a 25% local match of \$1,216. The required match is present in the agency's FY18 budget.

These funds can be used to support and develop programming and general operations including salaries, supplies, equipment, capital outlay, and other operating costs. We plan to use the funds to continue or expand classes at both centers, purchase equipment and supplies, and to cover other various ongoing expenses.

I recommend acceptance of these funds. I will plan to be present for discussion and questions.

Thank you for your consideration.

AGENDA ITEM 9:

TAX MATTERS

A. Monthly Collections Report

MANAGER'S COMMENTS:

Mr. Larry Warren, Tax Administrator, will present the Monthly Collections Report and be available for questions and discussion.

The report is for information only; therefore, no action is required.

Monthly Collections Report

Watauga County

Bank deposits of the following amounts have been made and credited to the account of Watauga County. The reported

totals do not include small shortages and overages reported to the Watauga County Finance Officer

Monthly Report July 2017

		rrent Month	Current Month Percentage		urrent FY Collections	Current FY Percentage	Previous FY Percentage
General County	2	Conections	1 er centage	2	conections	rercentage	rercentage
Taxes 2017	\$	1,841.46		\$	1,841.46		
Prior Year Taxes	Ψ	73,954.41		Ψ	73,954.41		
THO TOU TUNES		73,75 1.11			73,73 1.11		
Land Fill Fees		9,768.19			9,768.19		
Green Box Fees		ŕ			,		
Total County Funds	\$	85,564.06		\$	85,564.06		
Fire Districts							
Foscoe Fire	\$	1,637.50		\$	1,637.50		
Boone Fire		3,934.92			3,934.92		
Beaver Dam Fire		548.34			548.34		
Stewart Simmons Fire		796.13			796.13		
Zionville Fire		398.63			398.63		
Cove Creek Fire		436.60			436.60		
Shawneehaw Fire		720.00			720.00		
Meat Camp Fire		713.94			713.94		
Deep Gap Fire		392.86			392.86		
Todd Fire		435.22			435.22		
Blowing Rock Fire		956.62			956.62		
M.C. Creston Fire		99.57			99.57		
Foscoe Service District		108.34			108.34		
Beech Mtn. Service Dist.		0.00			0.00		
Cove Creek Service Dist.		0.00			0.00		
Shawneehaw Service Dis	t	7.95			7.95		
Total Fire Districts	\$	11,186.62			11,186.62		
<u>Towns</u>		205202			205202		
Boone		3,953.92			3,953.92		
Municipal Services		13.01			13.01		
Municipal MV Fee		0.00			0.00		
Blowing Rock		0.00			0.00		
Beech		0.00			0.00		
Seven Devils		0.00			0.00		
Total Town Taxes	\$	3,966.93		\$	3,966.93		
Total Amount Collected	\$	100,717.61		\$	100,717.61		

T C 11 .: D: .
Tax Collections Director

_Tax Administrator

AGENDA ITEM 9:

TAX MATTERS

B. Refunds and Releases

MANAGER'S COMMENTS:

Mr. Warren will present the Refunds and Releases Reports.

Board action is required to accept the Refunds and Releases Reports.



| WATAUGA COUNTY | RELEASES - 07/01/2017 TO 07/31/2017

P 1 tncrarpt

		CAT YEAR PROPERTY	BILL	EFF DATE JUR		VALUE		
OWNER NAME	E AND ADDRESS	REASON			REF NO		CHARGE	AMOUNT
PO I	MS, ROBERT ALLEN BOX 83	PP 2014 1742999 TAX RELEASES DECEASED SOI		07/31/2017 F07	6157	0	G01 F07 G01L F07L	2.50 .40 .25 .04
VILA	AS, NC 28692-0083							3.19
PO I	MS, ROBERT ALLEN BOX 83 AS, NC 28692-0083	PP 2014 200895500 TAX RELEASES DECEASED SOLI		F07		0	G01 F07 SWF G01L F07L	3.13 .50 80.00 .31 .05
								83.99
PO I	MS, ROBERT ALLEN BOX 83 AS, NC 28692-0083	PP 2015 1742999 TAX RELEASES DECEASED SOLI		07/31/2017 F07 ESTATE	6159	0	G01 F07 G01L F07L	2.50 .40 .25 .04
PO I	MS, ROBERT ALLEN BOX 83 AS, NC 28692-0083	PP 2015 200895500 TAX RELEASES DECEASED SOLI		F07		0	G01 F07 SWF G01L F07L	3.13 .50 80.00 .31 .05
PO I	AS, NC 28692-0083	PP 2016 1742999 TAX RELEASES DECEASED SOLI		F07	6161	0	G01 F07 G01L F07L	2.50 .40 .25 .04 3.19
PO F	AS, NC 28692-0083	PP 2016 200895500 TAX RELEASES DECEASED SOLI		07/31/2017 F07 ESTATE		0	G01 F07 SWF G01L F07L	3.13 .50 80.00 .31 .05



| WATAUGA COUNTY | RELEASES - 07/01/2017 TO 07/31/2017

P 2 tncrarpt

		CAT YEAR	BILL	EFF DATE		VALUE		
OWNER	NAME AND ADDRESS	PROPERTY REASON		JUR	REF NO		CHARGE	AMOUNT
1517370	BLOWING ROCK REALTY	PP 2014 517370999	2117	07/31/2017 C03		0	G01	78.25
	PO BOX 1770	TAX RELEASES MERGED WITH						
	BLOWING ROCK, NC 28605							
1517370	BLOWING ROCK REALTY	PP 2015 517370999		07/31/2017 C03		0	G01 G01L	78.25 7.83
	PO BOX 1770	TAX RELEASES MERGED WITH			6124		0011	86.08
	BLOWING ROCK, NC 28605	MERGED WIII	DR FRO	FERTIES				00.00
1517370	BLOWING ROCK REALTY	PP 2016 517370999	2280	07/31/2017		0	G01	78.25
	PO BOX 1770	TAX RELEASES MERGED WITH			6125			
	BLOWING ROCK, NC 28605	MERGED WITH	DK PKO	PERILES				
1514644	BLUE RIDGE CABINET CRAFTERS INC	PP 2016	2233	07/31/2017		0	G01 F02	26.64 5.11
	558 WARREN HOLLOW RD	514644999 TAX RELEASES			6122		FU2	31.75
	ZIONVILLE, NC 28698	BUSINESS CLO	SED ZU	715				31.75
1593480	CANTRELL, WILLIAM DARREN	PP 2010 10 593480999	33889	07/31/2017		0	G01 F01	5.32 .85
	11192 NC HWY 105 S	TAX RELEASES MH SOLD AFTE			6135		LF GB	62.00 25.00
	BANNER ELK, NC 28604	MH SOLD AFTE	R HOUS	SE BUILI 2003	,		GB	93.17
1502400	CAMEDELL WILLIAM DADDEN	DD 2011	0710	07/21/2017		0	T.D.	62.00
1593480	CANTRELL, WILLIAM DARREN	PP 2011 593480999		07/31/2017 F01		U	LF GB	25.00
	11192 NC HWY 105 S	TAX RELEASES MH SOLD AFTE			6136		F01 G01	.83 5.16
	BANNER ELK, NC 28604							92.99
1593480	CANTRELL, WILLIAM DARREN	PP 2012	642	07/31/2017		0	LF	62.00
	11192 NC HWY 105 S	PP 2012 593480999 TAX RELEASES		F01	6137		GB G01	25.00 5.01
	BANNER ELK, NC 28604	MH SOLD IN 2	2009 AF'	TER HOUSE BU	JILT		F01 G01L	.80
							F01L	.08
								93.39



WATAUGA COUNTY RELEASES - 07/01/2017 TO 07/31/2017

		CAT YEAR PROPERTY	BILL	EFF D	ATE JUR		VALUE		
OWNER	NAME AND ADDRESS	REASON				REF NO		CHARGE	AMOUNT
1593480	CANTRELL, WILLIAM DARREN	PP 2013	655 (07/31/	2017		0	SWF	62.00
	11192 NC HWY 105 S	PP 2013 593480999 TAX RELEASES MH SOLD IN 2	በበዓ ልፑ፣	TER HO	F01	6138		GB G01 F01	25.00 4.85 .78
	BANNER ELK, NC 28604	rm bollo in z	005 111	1110 110	ODL DO	111		G01L F01L	.49
									93.20
1593480	CANTRELL, WILLIAM DARREN	PP 2014	3058	07/31/	2017		0	SWF G01	80.00 4.85
	11192 NC HWY 105 S	593480999 TAX RELEASES MH SOLD 2009						F01 G01L	.78 .49
	BANNER ELK, NC 28604	1111 2012 2003	111 1111	110001	DOILI			F01L	.08
									86.20
1593480	CANTRELL, WILLIAM DARREN	PP 2015	2995 (07/31/	2017 F01		0	SWF G01	80.00 4.85
	11192 NC HWY 105 S	593480999 F01 TAX RELEASES 6140 MH SOLD IN 2009 AFTER HOUSE BUILT				F01 G01L F01L	.78		
	BANNER ELK, NC 28604	MI SOLD IN 2009 AFTER HOUSE BOILD						.08	
									86.20
1593480	CANTRELL, WILLIAM DARREN 11192 NC HWY 105 S	PP 2016	3121	07/31/	2017 F01		0	SWF G01	80.00 4.85
	11192 NC HWY 105 S	TAX RELEASES MH SOLD IN 2	በበዓ አፑ፣	רדף שח	TOT BIT	6141	141 T	F01 G01L	.78 .49
	BANNER ELK, NC 28604	MI SOLD IN 2	OOJ AL.	IER IIO	ODE DO	1111		F01L	.08
									86.20
1539926	CHIAROLANZIO, CARL III CHIAROLANZIO, DAWN A 1340 FLOWERS BRANCH RD	PP 2007 10	23328	07/31/	2017 F10		0	G01 F10	9.14 1.46
	1340 FLOWERS BRANCH RD	TAX RELEASES MOBILE HOME	מב פמע	T.WAGED	12 VR	6156 S AGO		LF GB	60.00 25.00
	DEEP GAP, NC 28618	MODILE HOME	WAD DA	LVAGED	12 110	5 AGO			95.60
1539926	CHIAROLANZIO, CARL III	DD 2008 10	26606 (N7/31/	2017		0	G01	8.86
1337720	CHIAROLANZIO, CARL III CHIAROLANZIO, DAWN A 1340 FLOWERS BRANCH RD	539926999 TAX RELEASES	20000	07/31/	F10	6155	O	F10 LF	1.42 62.00
	DEEP GAP, NC 28618	MOBILE HOME	WAS SAI	LVAGED	12 YR	S AGO		GB	25.00
	DEEL ONE, NC 20010								97.28



| WATAUGA COUNTY | RELEASES - 07/01/2017 TO 07/31/2017

	CAT YEAR BILL EFF DATE PROPERTY JUR	VALUE	
OWNER NAME AND ADDRESS	REASON REF NO	CHARGE	AMOUNT
1539926 CHIAROLANZIO, CARL III CHIAROLANZIO, DAWN A 1340 FLOWERS BRANCH RD DEEP GAP, NC 28618	PP 2009 1029835 07/31/2017 539926999 F10 TAX RELEASES 6154 MOBILE HOME WAS SALVAGED 12 YRS AGO	0 G01 F10 LF GB	8.61 1.38 62.00 25.00
1539926 CHIAROLANZIO, CARL III CHIAROLANZIO, DAWN A 1340 FLOWERS BRANCH RD DEEP GAP, NC 28618	PP 2010 1033051 07/31/2017 539926999 F10 TAX RELEASES 6153 MOBILE HOME WAS SALVAGED 12 YRS AGO	0 G01 F10 LF GB	8.36 1.34 62.00 25.00 96.70
1539926 CHIAROLANZIO, CARL III CHIAROLANZIO, DAWN A 1340 FLOWERS BRANCH RD DEEP GAP, NC 28618	PP 2011 1910 07/31/2017 539926999 F10 TAX RELEASES 6152 MOBILE HOME WAS SALVAGED 12 YRS AGO	0 LF GB F10 G01	62.00 25.00 1.30 8.11 96.41
1539926 CHIAROLANZIO, CARL III CHIAROLANZIO, DAWN A 1340 FLOWERS BRANCH RD DEEP GAP, NC 28618	PP 2012 750 07/31/2017 539926999 F10 TAX RELEASES 6151 MOBILE HOME WAS SALVAGED 12 YRS AGO	0 LF GB G01 F10 G01L F10L	62.00 25.00 7.86 1.26 .79
1539926 CHIAROLANZIO, CARL III CHIAROLANZIO, DAWN A 1340 FLOWERS BRANCH RD DEEP GAP, NC 28618	PP 2013 773 07/31/2017 539926999 F10 TAX RELEASES 6150 MOBILE HOME WAS SALVAGED 12 YRS AGO	0 SWF GB G01 F10 G01L F10L	97.04 62.00 25.00 7.61 1.22 .76
1539926 CHIAROLANZIO, CARL III CHIAROLANZIO, DAWN A 1340 FLOWERS BRANCH RD DEEP GAP, NC 28618	PP 2014 2410 07/31/2017 539926999 F10 TAX RELEASES 6149 MOBILE HOME WAS SALVAGED 12 YRS AGO	0 SWF G01 F10 G01L F10L	96.71 80.00 7.61 1.22 .76 .12 89.71
			07.71



| WATAUGA COUNTY | RELEASES - 07/01/2017 TO 07/31/2017

		CAT YEAR BILL EFF DATE PROPERTY JUR	VAI	LUE		
OWNER	NAME AND ADDRESS	REASON	REF NO		CHARGE	AMOUNT
1539926	CHIAROLANZIO, CARL III CHIAROLANZIO, DAWN A 1340 FLOWERS BRANCH RD DEEP GAP, NC 28618	PP 2015 2384 07/31/2017 539926999 F10 TAX RELEASES MOBILE HOME WAS SALVAGED 12 YE	6148 RS AGO	0	SWF G01 F10 G01L F10L	80.00 7.61 1.22 .76 .12
						89.71
1539926	CHIAROLANZIO, CARL III CHIAROLANZIO, DAWN A 1340 FLOWERS BRANCH RD DEEP GAP, NC 28618	PP 2016 2544 07/31/2017 539926999 F10 TAX RELEASES MOBILE HOME WAS SALVAGED 12 YE	6147 RS AGO	0	SWF G01 F10 G01L F10L	80.00 7.61 1.22 .76 .12
						89.71
1610640	DRUG AND ALCOHOL TESTING AUTHORITY, INC 838 STATE FARM RD STE 2 BOONE, NC 28607	PP 2014 3322 07/31/2017 610640999 F02 TAX RELEASES out of business	6128	0	G01 F02 G01L F02L	1.41 .23 .14 .02
	BOONE, NC 28607					1.80
1610640	DRUG AND ALCOHOL TESTING AUTHORITY, INC 838 STATE FARM RD STE 2 BOONE, NC 28607	PP 2015 3248 07/31/2017 610640999 F02 TAX RELEASES out of business	6129	0	G01 F02 G01L F02L	1.41 .23 .14 .02
						1.80
1610640	DRUG AND ALCOHOL TESTING AUTHORITY, INC	PP 2016 3360 07/31/2017 610640999 F02		0	G01 F02	1.41 .27
	838 STATE FARM RD STE 2 BOONE, NC 28607	TAX RELEASES out of business	6130		_	1.68
1639770	DWP INC	PP 2013 1150 07/31/2017 639770999 F05		0	G01 F05	1.60
	PO BOX 3562	TAX RELEASES	6142			.26
	BOONE, NC 28607	BUSINESS IS CLOSED				1.86
1639770	DWP INC	PP 2014 3703 07/31/2017 639770999 F05		0	G01 F05	1.60
	PO BOX 3562	TAX RELEASES BUSINESS IS CLOSED	6143		G01L F05L	.16
	BOONE, NC 28607	DOSTINED TO CHOOSE				2.05
						2.03



| WATAUGA COUNTY | RELEASES - 07/01/2017 TO 07/31/2017

		CAT YEAR PROPERTY	BILL	EFF DATE JUR		VALUE		
OWNER	NAME AND ADDRESS	REASON			REF NO		CHARGE	AMOUNT
1639770	DWP INC	PP 2015 639770999		07/31/2017 F05		0	G01 F05	1.60 .26
	PO BOX 3562	TAX RELEASES BUSINESS IS)	6144		G01L F05L	.16 .03
	BOONE, NC 28607							2.05
1587272	ESPRESSO NEWS	PP 2016 587272999	3019	07/31/2017 MS1		0	C02 G01	147.81 112.84
	267 HOWARD STREET	TAX RELEASES BUSINESS CLO		TCM	6145		MS1	75.71
	BOONE, NC 28607	DOSINESS CEC	עמפט					336.36
1587272	ESPRESSO NEWS	PP 2016 587272999	3019	07/31/2017 MS1		0	C02 G01	-147.81 -112.84
	267 HOWARD STREET	TAX RELEASES		MSI	6146		MS1	-75.71
	BOONE, NC 28607	Reversal of	releas	se 6145				-336.36
1592352	FOX, GARY WAYNE	PP 2015 592352999	2981	07/31/2017 F01		0	SWF G01	80.00 54.99
	249 HUBER HL			6133		F01 G01L	8.79 5.50	
	BOONE, NC 28607						F01L	.88
								150.16
1592352	FOX, GARY WAYNE	PP 2016 592352999	3107	07/31/2017 F01		0	SWF G01	80.00 54.99
	249 HUBER HL	TAX RELEASES BILLED UNDER		I SPARKS 2016	6134		F01 G01L	8.79 5.50
	BOONE, NC 28607						F01L	.88
								150.16
1574110	JAMES, RANDALL SMITH	PP 2008 10 574110999	27121	07/31/2017 F07		0	G01 F07	3.31 .53
	P. O. BOX 224	TAX RELEASES	}		6131			3.84
	VILAS, NC 28692							
1574110	JAMES, RANDALL SMITH	PP 2016 574110999	2880	07/31/2017 F07		0	G01 F07	5.45 .87
	P. O. BOX 224	TAX RELEASES INSOLVENT	;		6132		G01L F07L	.55 .09
	VILAS, NC 28692	TABOLVERY						6.96



| WATAUGA COUNTY | RELEASES - 07/01/2017 TO 07/31/2017

		CAT YEAR BILL PROPERTY		BILL EFF DATE JUR		VALUE			
OWNER NAME	AND ADDRESS	REASO				REF NO		CHARGE	AMOUNT
1634077 STRA	FIFORM STRENGTH & CONDITION	PP 20 63407		07/31	/2017 C02		0	G01 C02	70.21 91.96
662 I	HIGHWAY 105 EXT.	TAX RI	ELEASES F BUSINESS		C02	6166		G01L C02L	7.02 9.20
BOONI	E, NC 28607	001 01	c POSINESS					CUZL	178.39
									1/8.39
1634077 STRA	FIFORM STRENGTH & CONDITION	PP 20 63407		07/31	/2017 C02		0	G01 C02	70.21 91.96
662 I	HIGHWAY 105 EXT.	TAX RI	ELEASES F BUSINESS		302	6167		C02	162.17
BOONI	E, NC 28607	001 01	c POSINESS						102.17
1612606 TRIN	ITY SOFTWARE SOLUTIONS INC			07/31	/2017		0	G01	.97
288 I	DEER RUN RD		ELEASES		F05	6164		F05	.16
BOONI	E, NC 28607	out of	f business						1.13
1612606 TRIN	ITY SOFTWARE SOLUTIONS INC	PP 20		07/31	/2017		0	G01	.97
288 I	DEER RUN RD		ELEASES		F05	6165		F05	.16
BOONI	E, NC 28607	out of	f business						1.13
DETAIL SUMMARY	COUNT:	43	RELEASES	- TOT	AL		0		2,778.26

| WATAUGA COUNTY | RELEASES - 07/01/2017 TO 07/31/2017

P 8

RELEASES - CHARGE SUMMARY FOR ALL CLERKS

YEAR	CAT	CHARGE				AMOUN	т
2007 2007 2007 2007	PP PP	F10 G01 GB LF	DEEP GAP FIRE PP WATAUGA COUNTY PP GREEN BOX PP SOLID WASTE PP			1.4 9.1 25.0 60.0	4 0
						95.6	0
2008 2008 2008 2008 2008	PP PP	F07 F10 G01 GB LF	COVE CREEK FIRE PP DEEP GAP FIRE PP WATAUGA COUNTY PP GREEN BOX PP SOLID WASTE PP			.5 1.4 12.1 25.0 62.0	2 7 0
			2008	8	TOTAL	101.1	2
2009 2009 2009 2009	PP PP	F10 G01 GB LF	DEEP GAP FIRE PP WATAUGA COUNTY PP GREEN BOX PP SOLID WASTE PP			1.3 8.6 25.0 62.0	1 0
			2009	9	TOTAL	96.9	9
2010 2010 2010 2010 2010 2010	PP PP PP	F01 F10 G01 GB LF	FOSCOE FIRE PP DEEP GAP FIRE PP WATAUGA COUNTY PP GREEN BOX PP SOLID WASTE PP			.8 1.3 13.6 50.0 124.0	5 4 8 0 0
			2010	0	TOTAL	189.8	7
2011 2011 2011 2011 2011	PP PP	F01 F10 G01 GB LF	FOSCOE FIRE PP DEEP GAP FIRE PP WATAUGA COUNTY PP GREEN BOX PP SOLID WASTE PP			.8 1.3 13.2 50.0 124.0	0 7 0 0
			2013	1	TOTAL	189.4	0
2012 2012 2012 2012 2012 2012 2012 2012	PP PP PP PP PP	F01 F01L F10 F10L G01 G01L GB LF	FOSCOE FIRE PP FOSCOE FIRE LATE LIST DEEP GAP FIRE PP DEEP GAP FIRE LATE LIST WATAUGA COUNTY PP WATAUGA COUNTY LATE LIST GREEN BOX PP SOLID WASTE PP	Т		.8 .0 1.2 .1 12 1.2 50.0 124.0	0 8 6 3 7 9 0
			0.01	\sim	moma r	100 /	2
2013 2013 2013 2013 2013 2013 2013	PP PP PP PP	F01 F01L F05 F10 F10L G01 G01L	FOSCOE FIRE PP FOSCOE FIRE LATE LIST STEWART SIMMONS FIRE PP DEEP GAP FIRE PP DEEP GAP FIRE LATE LIST WATAUGA COUNTY PP WATAUGA COUNTY LATE LIST	Т		.7 .0 .2 1.2 .1 14.0 1.2	8 8 6 2 2 2 6 5

WATAUGA COUNTY RELEASES - 07/01/2017 TO 07/31/2017 P 9

RELEASES - CHARGE SUMMARY FOR ALL CLERKS

YEAR	CAT	CHARGE		AMOUNT
2013 2013	PP PP	GB SWF	GREEN BOX PP SOLID WASTE PP	50.00 124.00
			2013 TOTAL -	191.77
2014 2014 2014 2014 2014 2014 2014 2014	PP	F01 F01L F02 F02L F05 F05L F07 F07L F10 G01 G01L SWF	FOSCOE FIRE PP FOSCOE FIRE LATE LIST BOONE FIRE PP BOONE FIRE LATE LIST STEWART SIMMONS FIRE PP STEWART SIMMONS FIRE LATE LIST COVE CREEK FIRE PP COVE CREEK FIRE PP COVE CREEK FIRE LATE LIST DEEP GAP FIRE PP DEEP GAP FIRE LATE LIST WATAUGA COUNTY PP WATAUGA COUNTY LATE LIST SOLID WASTE USER FEE	.78 .08 .23 .02 .26 .03 .90 .09 1.22 .12 .99.35 2.11 240.00
			2014 TOTAL	345.19
2015 2015 2015 2015 2015 2015 2015 2015	PP PP PP PP PP PP PP PP PP PP	C02 C02L F01 F01L F02 F02L F05 F05L F07 F07L F10 G01 G01L SWF	BOONE PP BOONE LATE LIST FOSCOE FIRE PP FOSCOE FIRE LATE LIST BOONE FIRE LATE LIST BOONE FIRE LATE LIST STEWART SIMMONS FIRE PP STEWART SIMMONS FIRE LATE LIST COVE CREEK FIRE PP COVE CREEK FIRE PP DEEP GAP FIRE LATE LIST WATAUGA COUNTY PP WATAUGA COUNTY LATE LIST SANITATION USER FEE	91.96 9.20 9.57 .96 .23 .02 .42 .03 .90 .09 1.22 .12 225.52 22.46 320.00
			2015 TOTAL	682.70
2016 2016 2016 2016 2016 2016 2016 2016	PP PP PP PP PP PP PP PP PP	C02 F01 F01L F02 F05 F07 F07L F10 G01 G01L MS1 SWF	BOONE PP FOSCOE FIRE PP FOSCOE FIRE LATE LIST BOONE FIRE PP STEWART SIMMONS FIRE PP COVE CREEK FIRE PP COVE CREEK FIRE LATE LIST DEEP GAP FIRE PP DEEP GAP FIRE LATE LIST WATAUGA COUNTY PP WATAUGA COUNTY LATE LIST BOONE MUNICIPAL SERV DIST PP SANITATION USER FEE	91.96 9.57 .96 5.38 .16 1.77 .18 1.22 .12 256.01 7.86 .00 320.00
			2016 TOTAL	695.19
				0 550 06

SUMMARY TOTAL

2,778.26

| WATAUGA COUNTY | RELEASES - 07/01/2017 TO 07/31/2017

P 10

RELEASES - JURISDICTION SUMMARY FOR ALL CLERKS

		YEAR C				AMOUNT
	02 2 02 2 02 2 02 2 02 2	2015 C 2015 C 2015 G 2015 G 2016 C 2016 G	02 02L 01 01L 02	BOONE PP BOONE LATE LIST WATAUGA COUNTY PP		91.96 9.20 70.21 7.02 91.96 70.21
				C02	rotal	340.56
C) C) C)	03 2 03 2 03 2	2014 G 2015 G 2015 G 2016 G	01 01 01L 01	WATAUGA COUNTY PP WATAUGA COUNTY PP WATAUGA COUNTY LATE LIST WATAUGA COUNTY PP		78.25 78.25 7.83 78.25
				C03	FOTAL	242.58
	01 001 001 001 001 001 001 001 001 001	2010 F 2010 G 2010 G 2011 F 2011 F 2011 G 2011 L 2012 F 2012 G 2012 G 2012 G 2012 G 2013 G 2013 G 2013 G 2013 G 2014 F 2014 G 2014 G 2015 G 2015 G 2016 F 2016 G 2016 G 2016 G 2016 G	01 01 01 01 01 01 01 01 01 01 01 01 01 0	WATAUGA COUNTY PP WATAUGA COUNTY PP WATAUGA COUNTY PP WATAUGA COUNTY PP WATAUGA COUNTY LATE LIST WATAUGA COUNTY LATE LIST WATAUGA COUNTY PP WATAUGA COUNTY PP GREEN BOX PP SOLID WASTE PP FOSCOE FIRE PP SOLID WASTE PP FOSCOE FIRE PP FOSCOE FIRE PP FOSCOE FIRE LATE LIST WATAUGA COUNTY PP WATAUGA COUNTY PP GREEN BOX PP SOLID WASTE PP FOSCOE FIRE LATE LIST WATAUGA COUNTY PP WATAUGA COUNTY LATE LIST GREEN BOX PP SOLID WASTE PP FOSCOE FIRE LATE LIST WATAUGA COUNTY LATE LIST SOLID WASTE USER FEE FOSCOE FIRE PP FOSCOE FIRE LATE LIST WATAUGA COUNTY PP WATAUGA COUNTY LATE LIST SANITATION USER FEE FOSCOE FIRE PP FOSCOE FIRE LATE LIST WATAUGA COUNTY PP WATAUGA COUNTY PP WATAUGA COUNTY PP WATAUGA COUNTY PP WATAUGA COUNTY LATE LIST SANITATION USER FEE FOSCOE FIRE PP FOSCOE FIRE LATE LIST WATAUGA COUNTY LATE LIST SANITATION USER FEE FOOONE FIRE PP BOONE FIRE PP BOONE FIRE PP BOONE FIRE LATE LIST		.85 5.32 25.00 62.00 .83 5.16 25.00 62.00 .80 .08 5.01 .50 25.00 62.00 .78 .08 4.85 .49 25.00 62.00 .78 .08 4.85 .49 25.00 62.00 .78 .08 4.85 .49 25.00 62.00 .78 .08 .08 .09 .09 .09 .09 .09 .09 .09 .09
				F01 '	TOTAL	931.67
F(02 2 02 2	2014 F 2014 F	02 02L	BOONE FIRE PP BOONE FIRE LATE LIST		.23 .02

07/31/2017 17:02 Larry.Warren WATAUGA COUNTY RELEASES - 07/01/2017 TO 07/31/2017 P 11 tncrarpt

RELEASES - JURISDICTION SUMMARY FOR ALL CLERKS

JUR	YEAR CHARGE		AMOUNT	
F02 F02 F02 F02 F02 F02 F02 F02	2014 G01 2014 G01L 2015 F02 2015 F02L 2015 G01 2015 G01L 2016 F02 2016 G01	WATAUGA COUNTY PP WATAUGA COUNTY LATE LIST BOONE FIRE PP BOONE FIRE LATE LIST WATAUGA COUNTY PP WATAUGA COUNTY LATE LIST BOONE FIRE PP WATAUGA COUNTY PP F02 TOTAL	1.41 .14 .23 .02 1.41 .14 5.38 28.05	
		F02 TOTAL	37.03	
F05 F055 F055 F055 F055 F055 F055 F055	2013 F05 2013 G01 2014 F05 2014 F05L 2014 G01L 2014 G01L 2015 F05 2015 F05L 2015 G01 2015 G01L 2016 F05 2016 G01	STEWART SIMMONS FIRE PP WATAUGA COUNTY PP STEWART SIMMONS FIRE PP STEWART SIMMONS FIRE LATE LIST WATAUGA COUNTY PP WATAUGA COUNTY LATE LIST STEWART SIMMONS FIRE PP STEWART SIMMONS FIRE LATE LIST WATAUGA COUNTY PP WATAUGA COUNTY LATE LIST STEWART SIMMONS FIRE PP WATAUGA COUNTY PP WATAUGA COUNTY PP WATAUGA COUNTY PP FOS TOTAL COVE CREEK FIRE PP	.26 1.60 .26 .03 1.60 .16 .42 .03 2.57 .16 .16	
		F05 TOTAL	8.22	
F07 F07 F07 F07 F07 F07 F07 F07 F07 F07	2008 G01 2014 F07 2014 F07L 2014 G01 2014 G01L 2014 SWF 2015 F07 2015 G01 2015 G01 2015 G01L 2015 SWF 2016 F07 2016 G01 2016 G01L 2016 G01L	WATAUGA COUNTY PP COVE CREEK FIRE PP COVE CREEK FIRE LATE LIST WATAUGA COUNTY PP WATAUGA COUNTY LATE LIST SOLID WASTE USER FEE COVE CREEK FIRE PP COVE CREEK FIRE LATE LIST WATAUGA COUNTY PP WATAUGA COUNTY LATE LIST SANITATION USER FEE COVE CREEK FIRE PP COVE CREEK FIRE LATE LIST WATAUGA COUNTY LATE LIST WATAUGA COUNTY PP WATAUGA COUNTY PP WATAUGA COUNTY LATE LIST WATAUGA COUNTY LATE LIST SANITATION USER FEE	3.31 .90 .09 5.63 .56 80.00 .90 .09 5.63 .56 80.00 1.77 .18 11.08	
		F07 TOTAL	272.34	
F10 F10 F10 F10 F10 F10 F10 F10	2007 F10 2007 G01 2007 GB 2007 LF 2008 F10 2008 G01 2008 GB 2008 LF 2009 F10 2009 G01	F07 TOTAL DEEP GAP FIRE PP WATAUGA COUNTY PP GREEN BOX PP SOLID WASTE PP DEEP GAP FIRE PP WATAUGA COUNTY PP GREEN BOX PP SOLID WASTE PP DEEP GAP FIRE PP WATAUGA COUNTY PP	1.46 9.14 25.00 60.00 1.42 8.86 25.00 62.00 1.38 8.61	

07/31/2017 17:02 Larry.Warren | WATAUGA COUNTY | RELEASES - 07/01/2017 TO 07/31/2017

P 12 tncrarpt

RELEASES - JURISDICTION SUMMARY FOR ALL CLERKS

JUR	YEAR	CHARGE		AMOUNT
F10 F10 F10 F10 F10 F10 F10 F10 F10 F10	2012 2012 2012 2013 2013 2013 2013 2013	GB LF F10 G01 GB LF F10L G01L G01L G01L G01L G01L G01L G01L G	GREEN BOX PP SOLID WASTE PP DEEP GAP FIRE PP WATAUGA COUNTY PP GREEN BOX PP SOLID WASTE PP DEEP GAP FIRE PP WATAUGA COUNTY PP GREEN BOX PP SOLID WASTE PP DEEP GAP FIRE PP DEEP GAP FIRE LATE LIST WATAUGA COUNTY PP WATAUGA COUNTY LATE LIST GREEN BOX PP SOLID WASTE PP DEEP GAP FIRE LATE LIST GREEN BOX PP SOLID WASTE PP DEEP GAP FIRE LATE LIST WATAUGA COUNTY LATE LIST GREEN BOX PP SOLID WASTE PP DEEP GAP FIRE LATE LIST GREEN BOX PP SOLID WASTE PP DEEP GAP FIRE LATE LIST GREEN BOX PP SOLID WASTE PP DEEP GAP FIRE PP DEEP GAP FIRE LATE LIST WATAUGA COUNTY LATE LIST SOLID WASTE USER FEE DEEP GAP FIRE PP DEEP GAP FIRE PP DEEP GAP FIRE LATE LIST WATAUGA COUNTY PP WATAUGA COUNTY LATE LIST SANITATION USER FEE DEEP GAP FIRE PP DEEP GAP FIRE PP DEEP GAP FIRE LATE LIST SANITATION USER FEE FIO TOTAL	25.00 62.00 1.34 8.36 25.00 62.00 1.30 8.11 25.00 62.00 1.26 .13 7.86 .79 25.00 62.00 1.22 .12 7.61 .76 80.00 1.22 .12 7.61 .76 80.00 1.22 .12 7.61
	_0_0		F10 TOTAL	945.86
MS1 MS1 MS1			BOONE PP WATAUGA COUNTY PP BOONE MUNICIPAL SERV DIST PP MS1 TOTAL SUMMARY TOTAL	

Blank Page

AGENDA ITEM 10:

VAYA HEALTH QUARTERLY REPORT

MANAGER'S COMMENTS:

Ms. Margaret Pierce, Finance Director, will present the Vaya Health Quarterly Financial Report as required by Statute.

No action is required.



WATAUGA COUNTY

FINANCE OFFICE

814 West King St., Room 216 - Boone, NC 28607 - Phone (828) 265-8007 Fax (828) 265-8006

MEMORANDUM

TO: Deron Geouque, County Manager FROM: Margaret Pierce, Finance Director SUBJECT: Vaya Health Quarterly Reports

DATE: August 2, 2017

Attached is a copy of the quarterly fiscal monitoring report (FMR) from Vaya Health, formerly Smoky Mountain Center, for the quarter ended June 30 2017. This fiscal monitoring report was provided by Vaya Health to comply with the G.S. 122C-117(c).

excerpt from G.S. 122C-117(c)

(c) Within 30 days of the end of each quarter of the fiscal year, the area director and finance officer of the area authority shall provide the quarterly report of the area authority to the county finance officer. The county finance officer shall provide the quarterly report to the board of county commissioners at the next regularly scheduled meeting of the board. The clerk of the board of commissioners shall notify the area director and the county finance officer if the quarterly report required by this subsection has not been submitted within the required period of time. This information shall be presented in a format prescribed by the county. At least twice a year, this information shall be presented in person and shall be read into the minutes of the meeting at which it is presented. In addition, the area director or finance officer of the area authority shall provide to the board of county commissioners ad hoc reports as requested by the board of county commissioners.

LME / MCO NAME: VAYA H		-	FOR THE PERIO	D ENDING.	0/30/2017 (ullauc	lited-preliminary
of month in the fiscal year (July = 1, August = $2, \ldots$, June = 12)	=====>		12			
. REPORT OF BUDGET VS. ACTUAL						
Basis of Accounting: Modified Accrual X	(1)	(2)	(3)	(4)	(5)	(6)
(check one) Accrual	PRIOR 2015			CURRENT YEAR ACTUAL	BALANCE	ANNUALIZED
ITEM	BUDGET	ACTUAL	BUDGET	YR-TO-DATE	(Col. 3-4)	PERCENTAG
EVENUE	· ·				, ,	
ervice Fees from LME-Delivered Services	370,416	385,087	359,750	415,443	(55,693)	115.4
ledicaid Pass Through Funds	60,000	50,344	80,000	42,164	37,836	52.7
nterest Earned Rental Income	141,000 53,772	229,841 53,772	221,000 53,772	254,285 53,772	(33,285)	115.0 100.0
Budgeted Fund Balance * (Detail in Item 4, below)	17,736,308	55,772	39,381,509	55,772	39,381,509	0.0
Other Local	4,670,325	3,734,467	2,364,751	2,171,790	192,961	91.8
Total Local Funds	23,031,821	4,453,511	42,460,782	2,937,454	39,523,328	6.9
County Appropriations (by county, includes ABC Funds):						
Alexander County	37,825	37,825	50,000	50,000	-	100.0
Alleghany County	115,483	115,483	115,483	115,483	-	100.0
Ashe County	189,566	189,566	189,566	189,566	-	100.0
Avery County Buncombe County	89,600 600,000	89,600 600,000	89,600 600,000	89,600 600,000	-	100.0 100.0
Caldwell County	118,538	119,377	119,628	119,638	(10)	100.0
Cherokee County	75,000	75,000	75,000	75,000	-	100.0
Clay County	15,000	15,000	15,000	15,000	-	100.0
Graham County	6,000	6,000	6,000	6,000	-	100.0
Haywood County Henderson County	101,900	116,762	101,900	100,387	1,513	98.9 100.0
Henderson County Jackson County	528,612 123,081	528,612 123,081	528,612 123,081	528,612 123,081	-	100.0
Macon County	106,623	106,623	106,623	106,623	-	100.0
Madison County	30,000	30,000	30,000	30,000	-	100.0
McDowell County	67,856	67,856	67,856	67,856	-	100.0
Mitchell County	18,000	18,000	18,000	18,000	- (540)	100.0
Polk County Rutherford County	76,991 102,168	78,314 102,168	77,991 102,168	78,510 102,168	(519)	100.6 100.0
Swain County	25,000	25,799	32,260	26,025	6,235	80.6
Transylvania County	99,261	99,261	99,261	99,261	-	100.0
Watauga County	171,195	171,195	171,194	171,194	-	100.0
Wilkes County	264,200	266,718	266,810	266,327	483	99.8
Yancey County	26,000	26,000	26,000	26,000	- 7 700	100.0
Total County Funds	2,987,899	3,008,241	3,012,033	3,004,331	7,702	99.7
.ME Systems Admin. Funds (Cost Model)	0.444.507	0.444.507	420.404	120 101	-	
DMH/DD/SAS Administrative Funds (% basis) DMH/DD/SAS Services Funding	2,441,587 64,720,453	2,441,587 62,587,966	138,494 57,870,471	138,494 59,796,463	(1,925,992)	103.3
DMA Capitation Funding	304,657,129	307,814,900	317,256,174	320,350,759	(3,094,585)	100.9
DMA Risk Reserve Funding	6,217,492	6,258,689	6,474,616	6,467,872	6,744	99.9
All Other State/Federal Funds	101,000	80,566	17,000	19,960	(2,960)	117.4
Total State and Federal Funds	378,137,661	379,183,708	381,756,755	386,773,548	(5,016,793)	102.6
OTAL REVENUE	404,157,381	386,645,460	427,229,570	392,715,333	34,514,237	91.9
XPENDITURES:						
ystem Management/Administration/Care Coordination	52.065.620	46,275,865	61,766,160	48,735,659	13,030,501	78.9
ME Provided Services	4,042,644	2,850,572	2,859,229	2,782,116	77,113	97.3
Provider Payments (State Funds)	335,399,045	324,388,145	347,652,505	339,766,223	7,886,282	97.7
Provider Payments (Federal Funds)	7,853,268	6,677,173	9,957,540	8,858,430	1,099,110	88.9
Provider Payments (County/Local)	3,235,764	3,016,429	3,284,486	3,172,224	112,262	96.5
All Other	1,561,040	1,296,009	1,709,650	1,329,586	380,064	77.7
TOTAL EXPENDITURES	404,157,381	384,504,193	427,229,570	404,644,238	22,585,332	94.7
let Income (from Operations and Risk Reserve)		2,141,267		(11,928,904)		
Reginning Unrestricted/Unassigned Fund Balance		67,730,176		8,031,041		
Balance in Restricted DMA Risk Reserve		24,877,639		31,345,510		
Current Estimated Unrestricted/Unassigned Fund Balance	1.99%	8,031,041	2.80%	11,943,371		
and percent of budgeted expenditures						
2. CURRENT CASH POSITION						
Current Cash in Bank (Including Risk Reserve)		101,630,364				
3. SERVICE EXCEPTIONS (Provided Based on System Capability)						
Services authorized but not billed (IBNR)		14,872,020				

LME / MCO NAME:		VAYA HEALTH		FOR THE PERIO	DD ENDING:	6/30/2017 (unaudited-preliminary)	
# (of month in the fiscal year	(July = 1, August = 2, , June = 12) ===	====>	12	_		
					Utilized Year-	Remaining	
4.	DETAIL ON BUDGETED	FUND BALANCE		Budgeted	to-Date	Balance	% Utilized
	Payments to Providers	FY1516 MOE unspent-alloc to FY1617		170,735	170,735	-	100.00%
	Payments to Providers	Single Stream Replacement Funding		20,622,914	16,575,241	4,047,673	80.37%
	Payments to DMA	Risk Reserve Match Contribution		2,325,656	2,325,656	-	100.00%
	Other Initiatives	C3@356 Urgent Care Funding		2,943,481	2,919,390	24,091	99.18%
	Other Initiatives	Western Region Crisis Expansion		350,000	349,871	129	99.96%
	Other Initiatives	Northern Region Crisis Expansion		9,500	9,500	-	100.00%
	Other Initiatives	Child Facility Based Crisis		0	0	-	-
	Other Initiatives	FBC in Caldwell County		100,000	30,276	69,724	30.28%
	Other Initiatives	IDD Crisis Service Expansion		960,000	560,065	399,935	58.34%
	Other Initiatives	Integrated Collab Care Svc Initiatives		4,808,733	3,018,547	1,790,186	62.77%
	Other Initiatives	Admin Office - Relocation Fund		528,618	340,521	188,097	64.42%
	Other Initiatives	Technology Enabled Care and Expo		104,460	25,521	78,939	24.43%
	Other Initiatives	Youth Villages LifeSet Program		629,027	629,027	-	100.00%
	Other Initiatives	Mediation, Transcription & Other Legal		470,000	166,211	303,789	35.36%
	Other Initiatives	Equipment & Leasehold Improvements		807,338	456,151	351,187	56.50%
	Other Initiatives	TCLI Legal Aid		475,000	412,500	62,500	86.84%
	Other Initiatives	Replacement Bridge Funding		192,467	192,467	-	100.00%
	Other Initiatives	Data Security Initiatives		322,890	207,017	115,873	64.11%
	Other Initiatives	Medicaid Reform Readiness		125,000	79,516	45,484	63.61%
	Other Initiatives	Community Engagement/Awareness		674,830	642,516	32,314	95.21%
	Other Initiatives	Peer Run Recovery Centers		77,400	50,000	27,400	64.60%
	Other Initiatives	MAHEC		358,960	369,525	(10,565)	102.94%
	Other Initiatives	Jail Diversion		65,000	65,000	` -	100.00%
	Other Initiatives	Medication Assisted Tx for Opioid Users		250,000	27,940	222,060	11.18%
	Other Initiatives	Project Search		70,000	54,092	15,908	77.27%
	Other Initiatives	Substance Use Recovery Housing		200,000	167,467	32,533	83.73%
	Other Initiatives	Veteran's Program		225,000	24,983	200,017	11.10%
	Other Initiatives	Rebranding		1,389,500	422,115	967,385	30.38%
	Other Initiatives	WNC SU Alliance		125,000	111,872	13,128	89.50%

* We certify (a) this report to contain accurate and complete information, (b) explanations are provided for any expenditure item with an annualized expenditure rate greater then 110% and for any revenue item with an annualized receipt rate of less than 90%, and (c) a copy of this report has been provided to each county manager in the catchment area".

			7/31/2017		
LME / MCO Director	Date	LME/MCO Finance Officer	Date	Area Board Chair	Date
Overteels Finant Manitesian Barret	Fundamentian of Deviation and Fund	dit Vi			

VAYA HEALTH

For the period ending: 6/30/2017 (unaudited-preliminary)

ITEM Explanation

Total Fund Balance Appropriated/Utilized to Date

Revenues Less than 90% Medicaid Pass Through Funds (52.7%) Fund Balance Appropriated (0.00%) Swain County MOE (80.7%)

Pass Through services not being used the last several months of FY 16-17. Billing is direct between the Division and NCTracks. Fund Balance Appropriation is budgeted - but no actual will be recorded on the financial statements.

39.381.509

30,403,724

8.977.786

77.20%

Swain County ABC funds are under the estimated Budget amount as of 6/30/2017.

Expenditures Exceeding 110%

Other Notes

Please note that any ABC funds collected will be shown in the same line as MOE funds for that county. ABC Funds are recorded on a Cash Basis.

The reason that the Unrestricted/Unassigned Fund Balance at the beginning of FY 15-16 is so much higher than Unrestricted/Unassigned Fund Balance at the beginning of of FY 16-17 is due to all the Commitments that the Board of Directors for Vaya Health have approved. These amounts have been removed from the <u>Unrestricted/Unassigned Fund Balance</u> Section and are now being considered <u>Board Committed Fund Balance</u>.

The Net Loss (Current Estimated Unrestricted/Unassigned Fund Balance) through 6/30/2017 is expected due to the use of Fund Balance for Community Reinvestment Initiatives and the large reduction in Single Stream Funding for FY 16-17 that had to be replaced with Fund Balance.

AGENDA ITEM 11:

MISCELLANEOUS ADMINISTRATIVE MATTERS

A. Boards and Commissions

MANAGER'S COMMENTS:

Economic Development Commission

The terms of two members of the Economic Development Commission expired in June. Mr. Ed Evans and Mr. Tommy Sofield have served two consecutive terms and are, therefore, not eligible for reappointment. Each term is for three years.

Nursing Home Community Advisory Committee

Ms. Stevie John, Regional Ombudsman with the High Country Council of Governments, has requested that Ms. Pat Taylor be reappointed to the Adult Care Home Community Advisory Committee. This is a first reading.

Brenda Lyerly

Chair of the Board

468 New Market Blvd.

Boone, NC 28607

Johnny Riddle Vice-Chair

www.regiond.org

Chris Jones Secretary

Valerio Jaynes Treasurer

Voice: 800-735-8262

Phone: 828-265-5434 Fax: 828-265-5439

March 3, 2017

Anita J. Fogle Clerk to the Board 814 West King Street Suite 205 Boone, NC 28607

Dear Ms. Fogle:

The term of appointment of Ms. Pat Taylor the Watauga County Adult Care Home Community Advisory Committee will expire March 4, 2017. She has indicated his desire to be reappointed for an additional three-year term.

Please submit Ms. Taylor's name to the Commissioners for their consideration and let me know their decision at your earliest convenience. The request for renomination is attached.

Sincerely,

Stevie John, MSW

Regional Long Term Care Ombudsman

Enclosure

Renomination form

HCC00

ET:9T LT0Z/60/80

EBOW- 828262439 LO-17 16:10 FROM- 828265439 TO-17

LONG TERM CARE COMMUNITY ADVISORY COMMITTEE

Nominee Background Information Name
Home Address 1190 Fair Day Drive Phone(H) 328 264-4195 Boome MC 28607 Zip Code 28607
Business Address Phone (W)
Zip Code
Email Address tay 9 28@ Dell Sorath, Net
OccupationRetired
Number of hours available per month for this position
Education Associate of Arts
Business and civic experience and skills
Sourcise Rotary
Areas of expertise and interest/skills winked out surious for Boyeats
Areas of expertise and interest/skills Tenked out surions for Boyeats Therest in lying an advicate for residents in Rang int
THE FOLLOWING PERSONS ARE EXCLUDED BY LEGISLATION FROM SERVING ON THE COMMITTEE:
 Persons or immediate family member of persons with a financial interest in a home served by a committee. An employee or governing board member or immediate family member of an employee or governing board member of a home served by a committee. (A person paid by a home as a
consultant is considered an employee). 3. The immediate family member of a patient in a home served by a committee. An "immediate family member" is defined as mother, father, sister, brother, spouse, child, grandmother, grandfather, and in-laws for the above.
I CERTIFY THAT NONE OF THE EXCLUSIONS LISTED ABOVE APPLY TO ME. I UNDERSTAND THAT I MUST NOTIFY THE OMBUDSMAN IMMEDIATELY IF MY SITUATION CHANGES WITH RESPECT TO THE ABOVE EXCLUSIONS.
Signature of Applicant Date 2-24-17
Nomination form submitted by
Name

Blank Page

AGENDA ITEM 11:

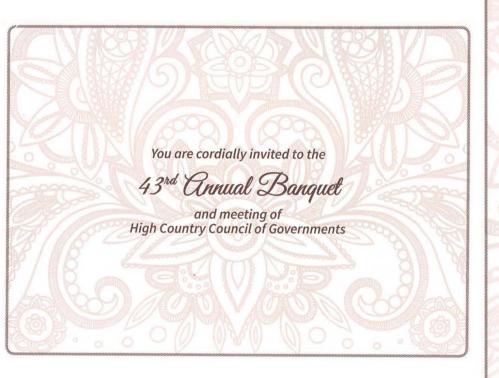
MISCELLANEOUS ADMINISTRATIVE MATTERS

B. Announcements

MANAGER'S COMMENTS:

The High Country Council of Governments' Annual Banquet is scheduled for Friday, September 8, 2017, at Linville Ridge. If you wish to attend, please notify Anita so she may assist with registration.

The Trustees of Caldwell Community College & Technical Institute invites the Board of Commissioners to a meeting on Wednesday, September 20, 2017, at 6:00 P.M. at the Watauga Instructional Facility on Hwy 105 Bypass, Boone NC, in Room 112.



Event Details

081517 BCC Meeting

Past

\$40.00 Per Person

Schedule of Events Reception (Cash Bar) 6:00 - 7:00pm

Date and Location

Friday, September 8, 2017 Club House Dining Room Linville Ridge Resort

7:00 - 7:30pm **Buffet Dinner**

Presentation of Awards

7:30 - 8:30pm

Networking 8:30 - 10:00pm

RSVP Deadline August 25, 2017

Important Information

- Refunds can be given if cancellations are provided prior to RSVP deadline of August 25, 2017.
- > If your guest is not being paid for by your local government entity or organization, please remit payment with RSVP.
- There is a strict cap for seating capacity. Please respect RSVP deadline.
- We are unable to accept payments of any kind at the door.
- Valet parking included.
- Directions: From Gate House follow yellow stripe in road to Club House Dining Room on the right.
- For questions please contact Tanna at 828-265-5434 x.101 or tgreathouse@regiond.org.

120



Caldwell Community College and Technical Institute

Office of the President





Dear Mr. Geouque:

The Trustees of Caldwell Community College and Technical Institute would like to schedule a joint meeting of the College Board of Trustees and the Watauga County Commissioners on Wednesday, September 20, 2017 at 6:00 p.m. at the Watauga Instructional Facility on Hwy 105 By-pass, Room 112.

Will you please check the date and time with the Commissioners and let my assistant, Donna Church know either by e-mail: dehurch@cceti.edu or phone: 828-726-2210, if September 20 at 6:00 p.m. will accommodate the Watauga County Commissioners schedule. Since a meal will be provided, we will need to know who will attend by Monday, September 11.

Sincerely,

Mark J. Poarch, Ed.D.

President

AGENDA ITEM 12:	AGEN	JDA	ITEM	12:
------------------------	------	-----	-------------	-----

PUBLIC COMMENT

AGENDA ITEM 13:

BREAK

AGENDA ITEM 14:

CLOSED SESSION

Attorney/Client Matters – G. S. 143-318.11(a)(3)